



## Prepared by Melissa Huffman

# FEMA Region 6 Weather Threat Briefing

Monday, December 23, 2024

**Disclaimer:** The purpose of this briefing is to provide a <u>Regional</u> weather threat assessment and is meant as a general overview. County/Parish decision makers should consult their local NWS forecast offices for the latest detailed, local weather information.

To find your local NWS forecast office, go to <u>www.weather.gov/srh</u>.



- Marginal risk of heavy rainfall (level I out of 4) over E OK, AR, NW LA and ETX on Tuesday and Thursday.
- Marginal risk for severe storms (level I out of 5) over S Ctrl/SETX on Tuesday;
   damaging winds the main threat.
- Travel impacts possible along I-25 from snowfall above 7000 feet in N/NE NM late Wednesday/Wednesday night.
- Minor river flooding will continue in NE AR through the upcoming week. Additional minor flooding could develop in AR from rainfall this week.





## FEMA Region 6 Threat Matrix

**Next 5 Days** 

	Monday, Dec 23	Tuesday, Dec 24	Wednesday, Dec 25	Thursday, Dec 26	Friday, Dec 27
Severe Storms		S Ctrl/SETX			
Heavy Rain / Flash Flooding		SE OK,AR, NW LA, NE/SE TX		E OK,AR, NW LA, N/E/SETX	
Fire Weather					
Winter Weather			N/NE NM		
River Flooding	NE AR	NE AR	NE AR	NE AR	NEAR

\*Threat levels are based on FEMA Region 6 criteria. State or local threat level criteria may differ.\*
For more details on the colors in the threat matrix refer to the last slide in this briefing.

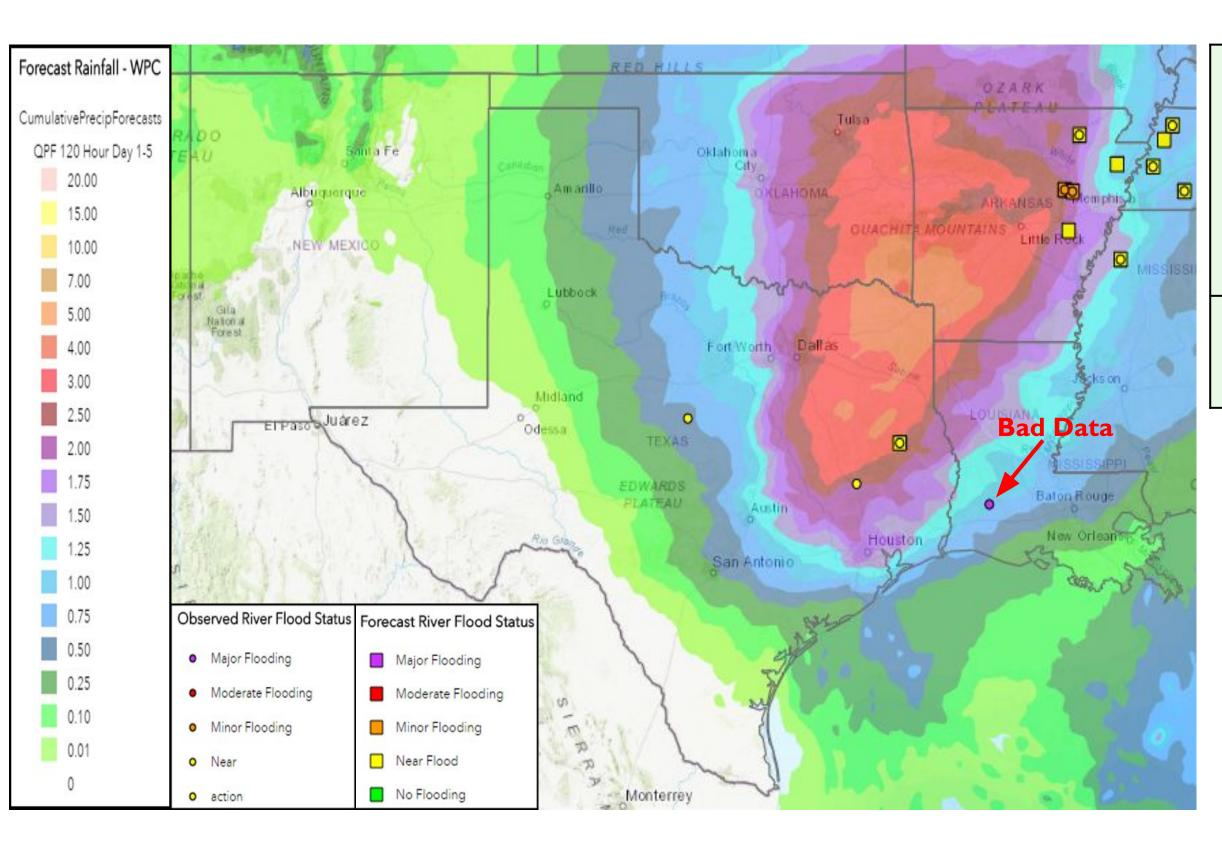
Risk Levels	Little to None	Minor	Moderate	Major	Extreme





#### 5-Day Precipitation Forecast & River Flood Status

Note: Even though the image displays 5 days of forecasted rainfall, river forecasts only include 1-2 days of rainfall

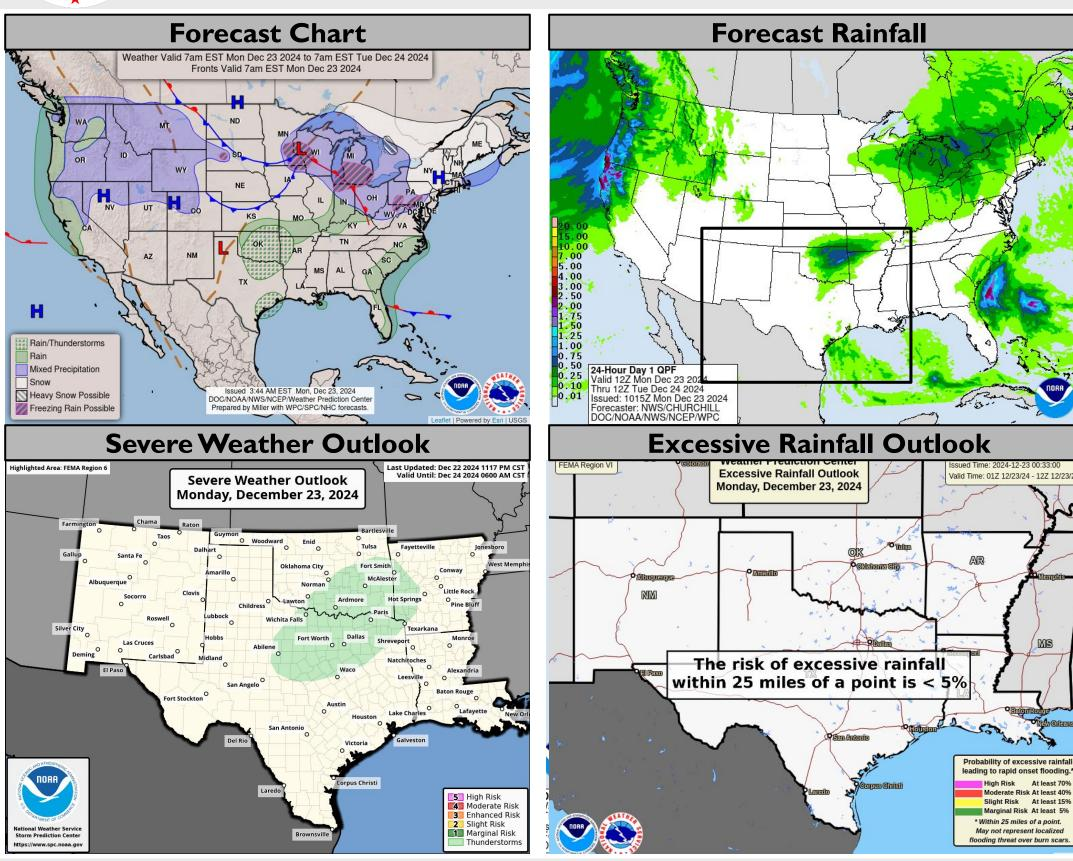


Minor river flooding in NE AR with flooding of low-lying pastures and swampland as well as inundation of roads in Henry Gray Hurricane Lake Wildlife Management area.

Additional minor flooding could occur in AR from rainfall this week.



## Today's Weather

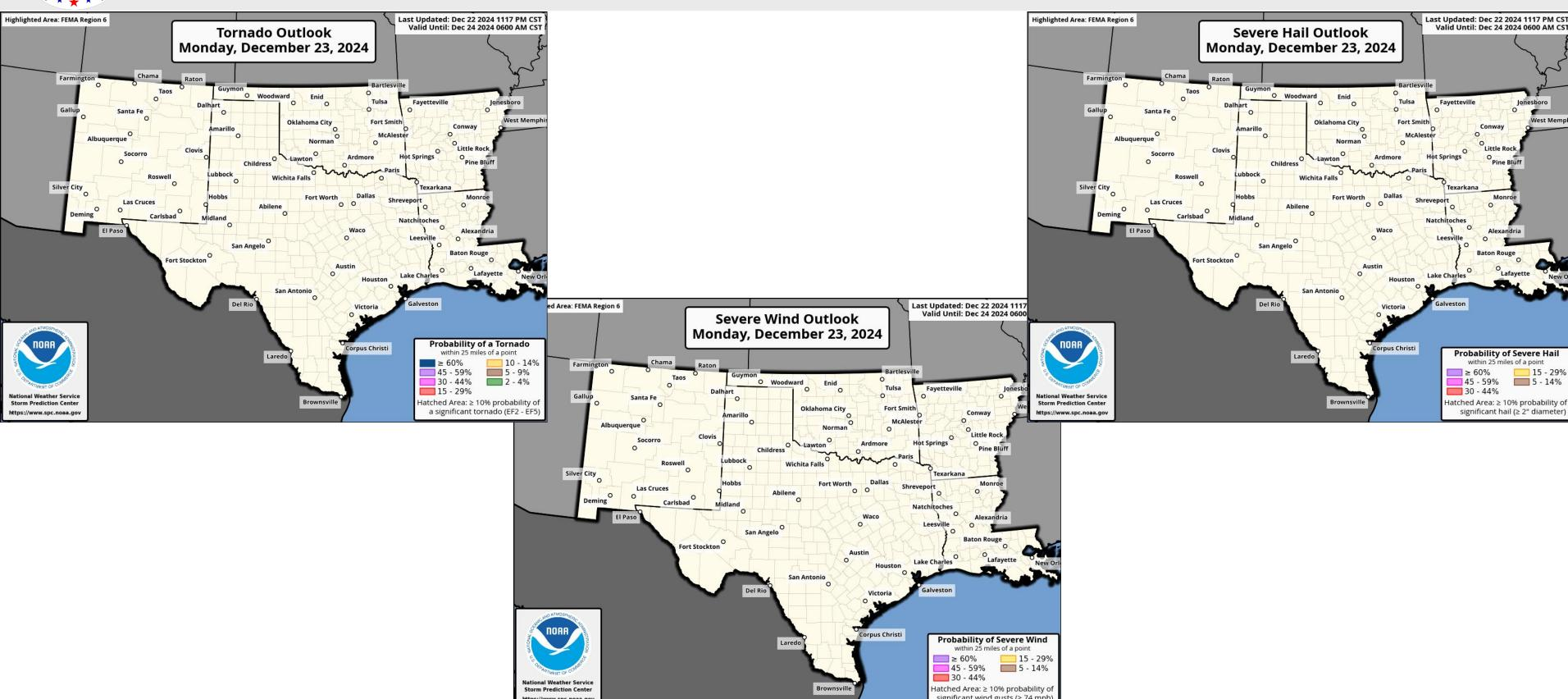


No significant weather expected.





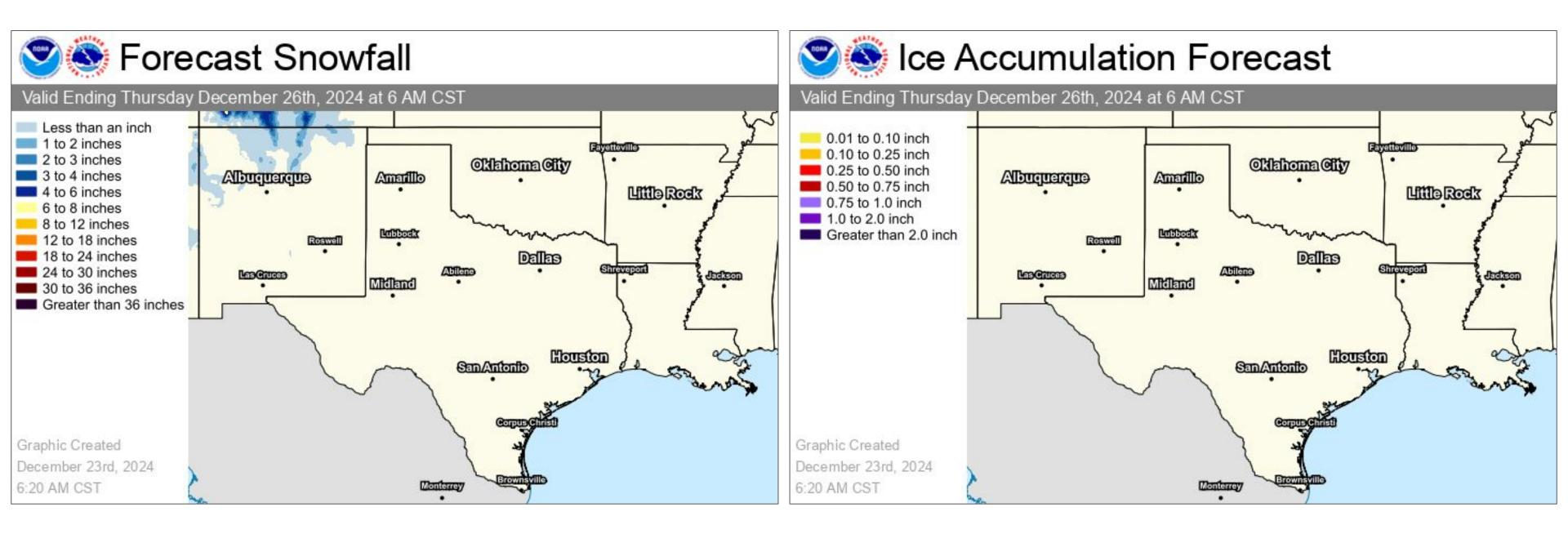
#### Today's Tornado & Severe Wind / Hail Probabilities





#### Winter Weather

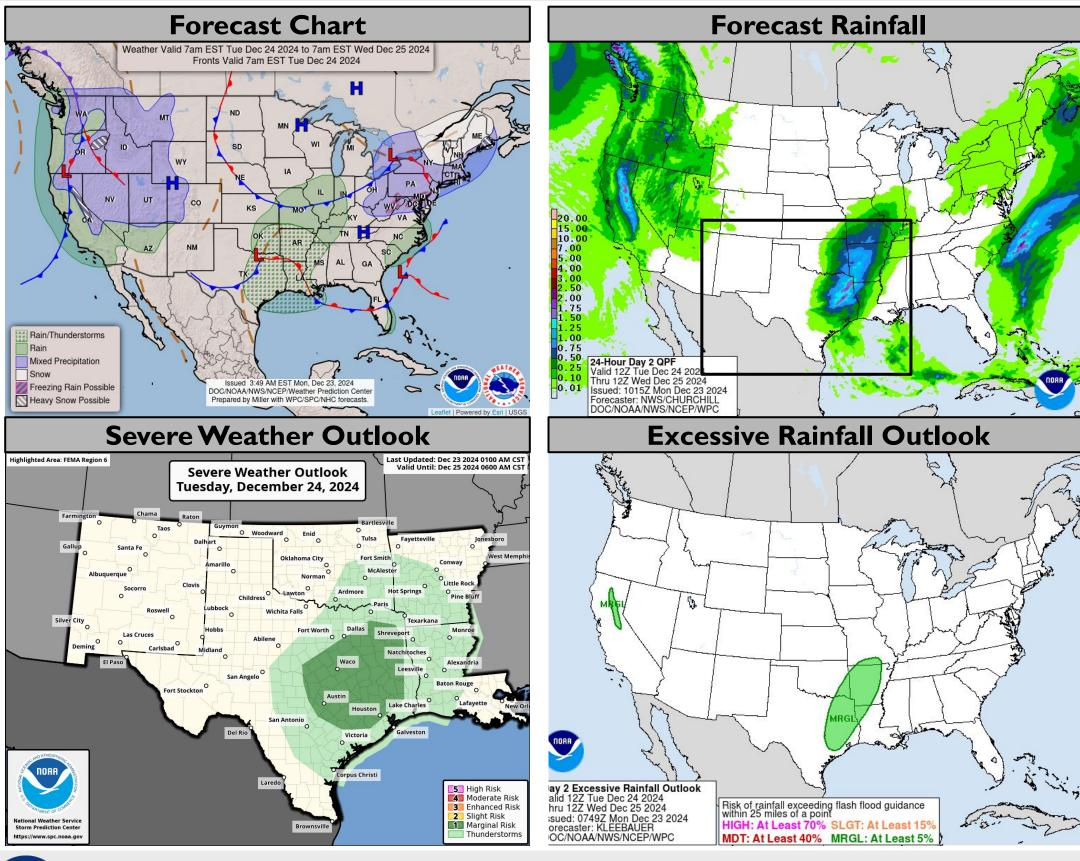
#### Through the next 3 days







#### Tomorrow's Weather

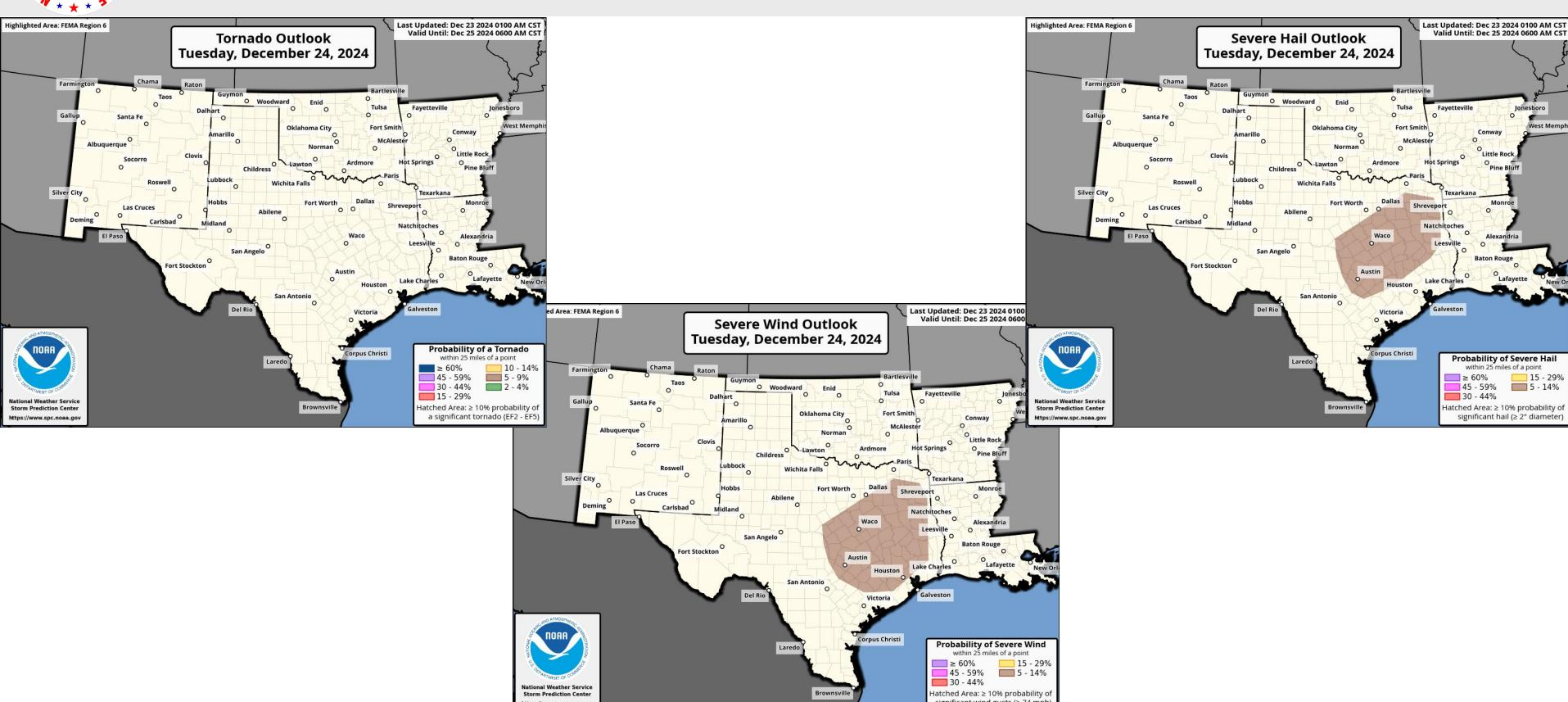


Marginal risk of excessive rainfall (level I out of 4) over SE OK, AR, NW LA, NE/SETX

Marginal risk for severe storms (level I out of 5) over S Ctrl/SE TX; damaging winds the main threat

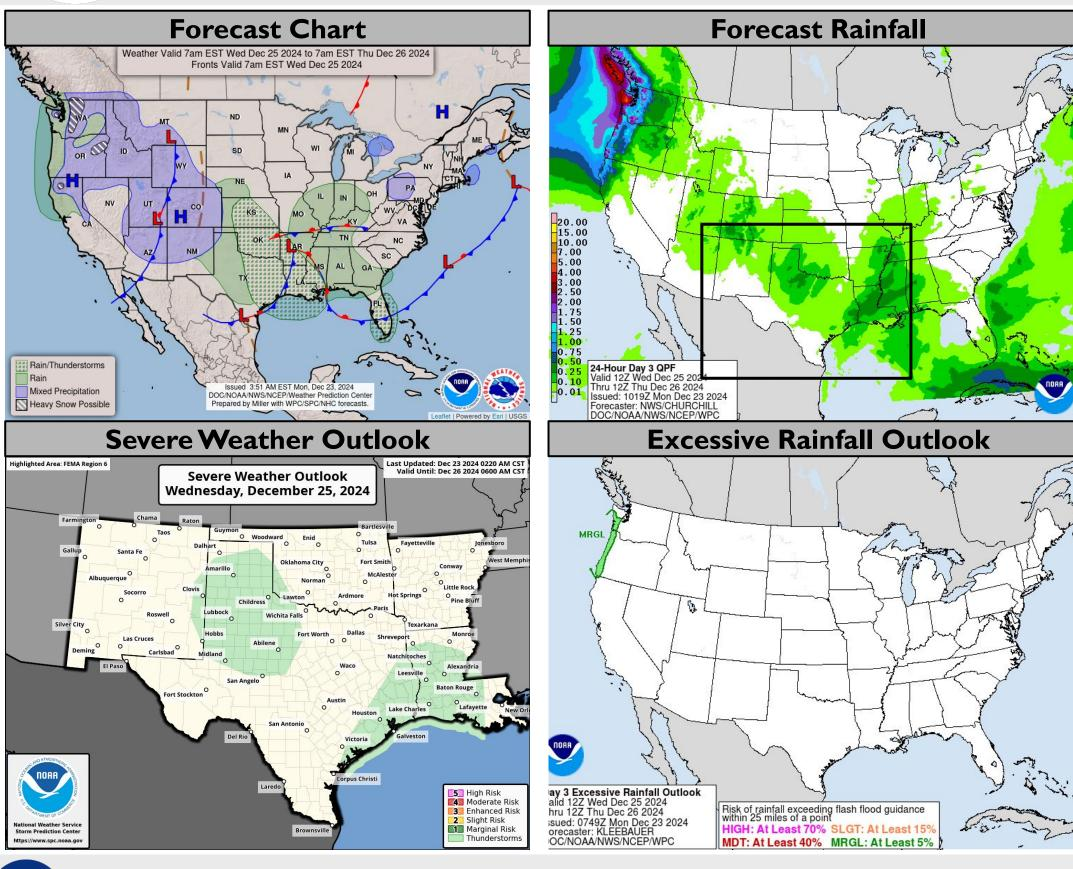


#### Tomorrow's Tornado & Severe Wind / Hail Probabilities





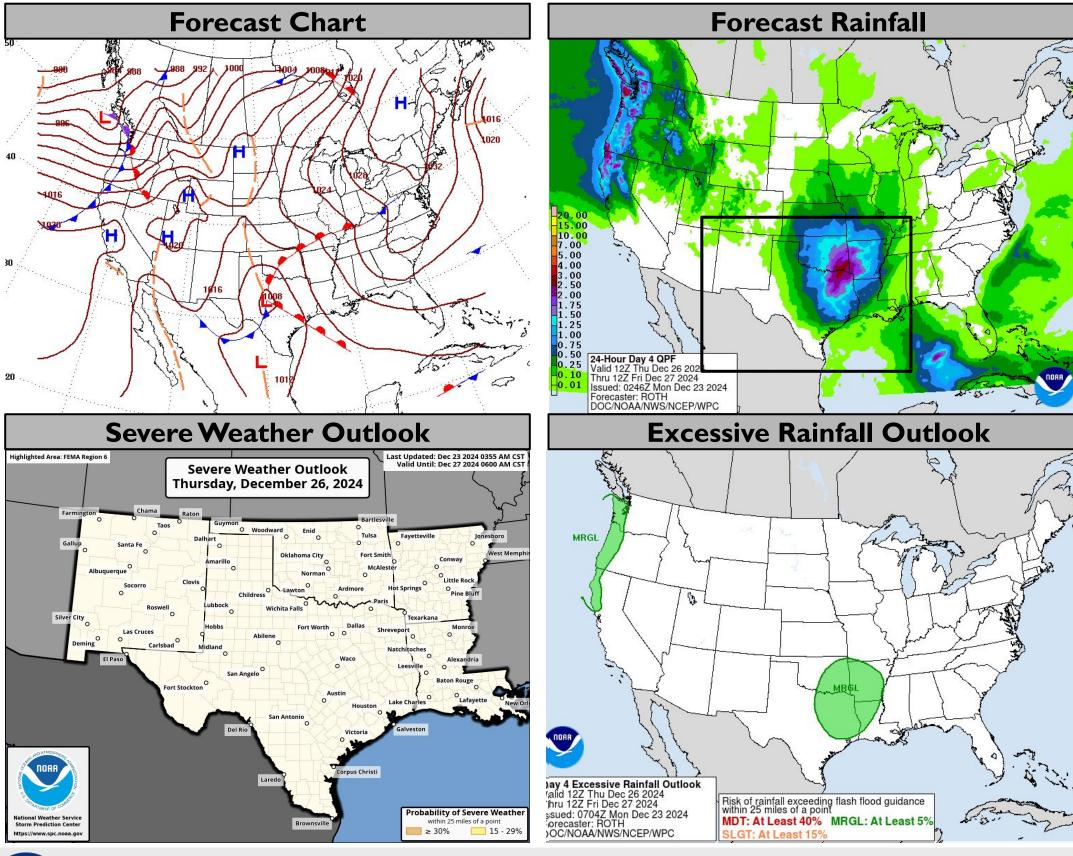
## Wednesday's Weather



Possible travel impacts late Wednesday above 7000 feet across N/NE NM including I-25 at Raton Pass.



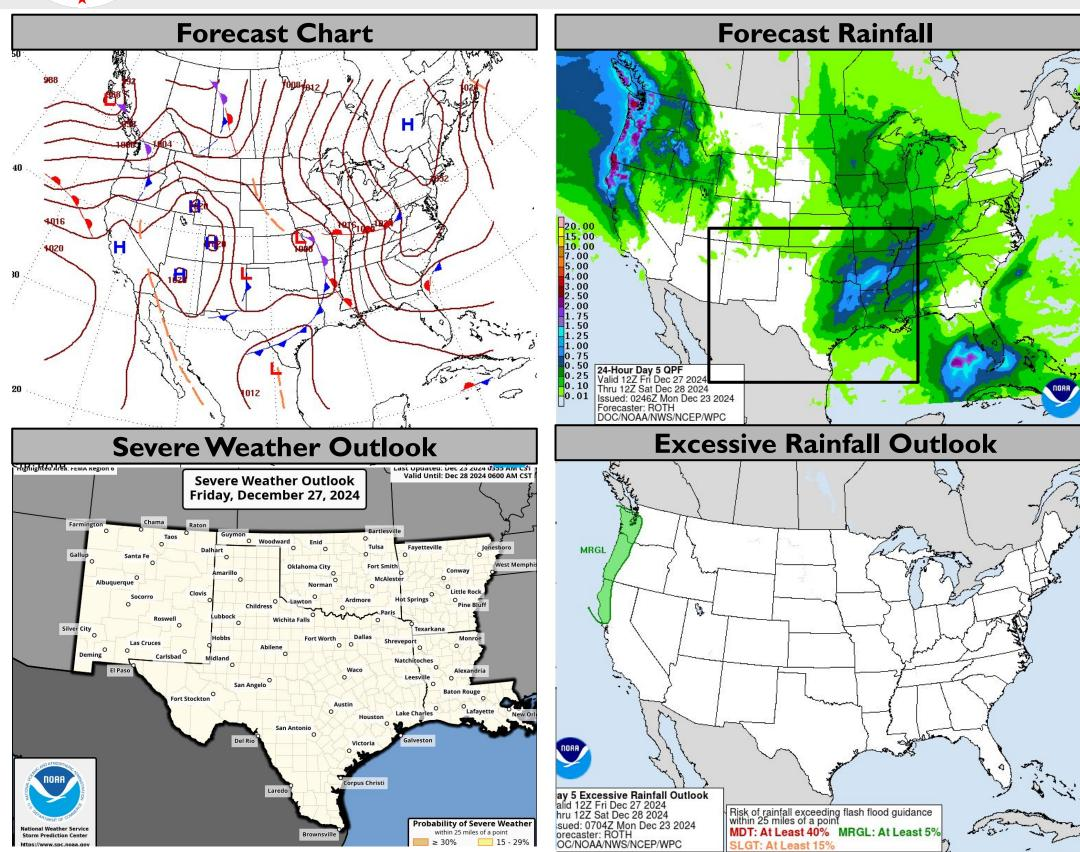
### Thursday's Weather



Marginal risk of excessive rainfall (level I out of 4) over E OK, AR, NW LA and N/E/SETX



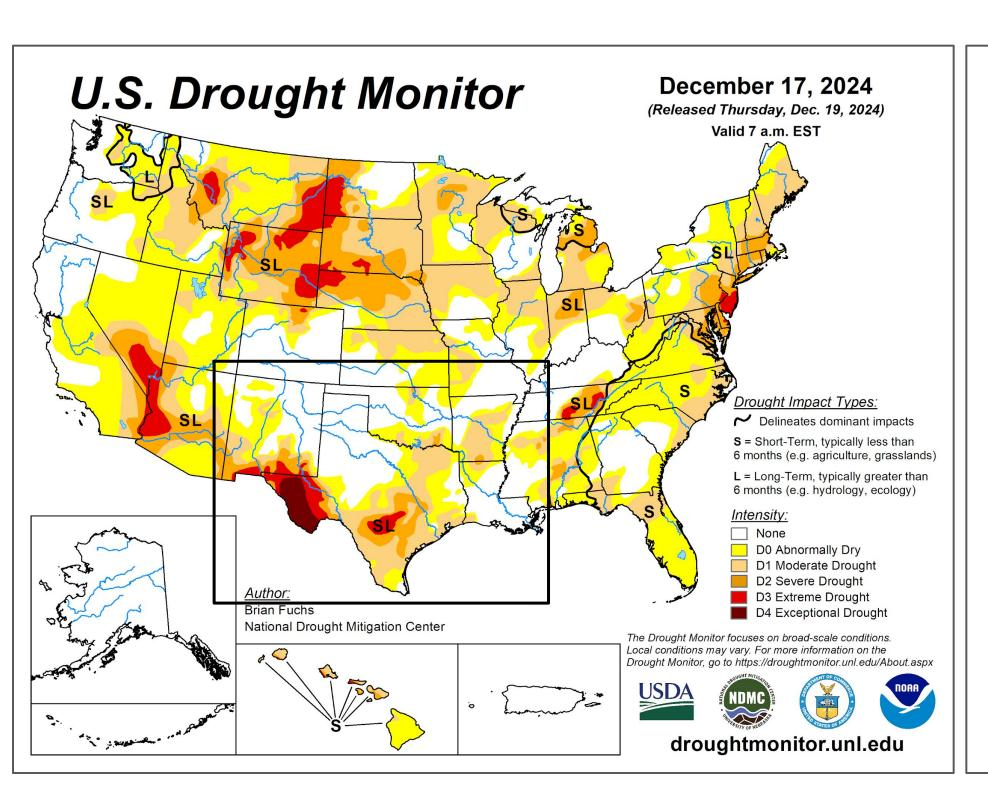
## Friday's Weather

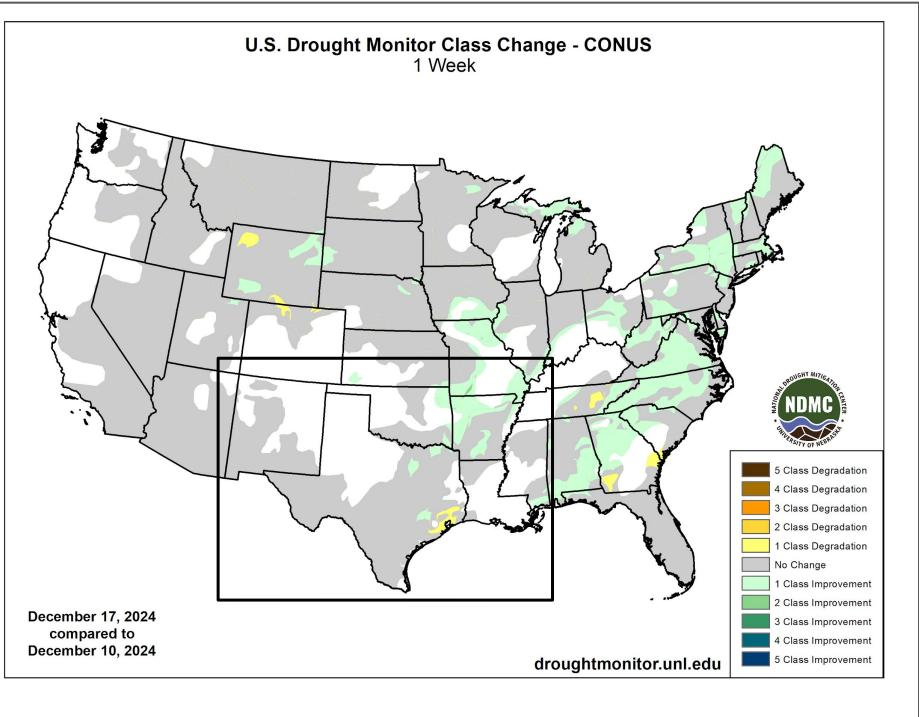


No significant weather expected.



## Drought Monitor



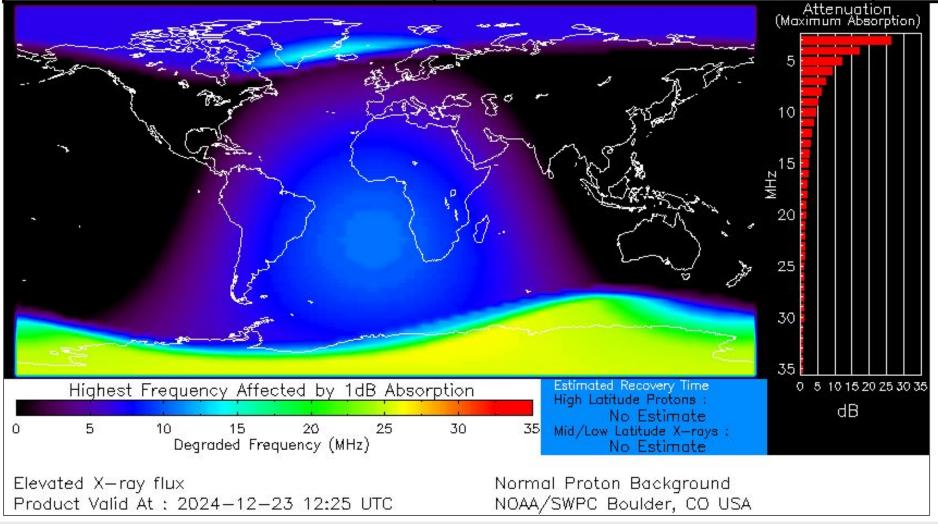






## Space Weather 3-Day Forecast

	Monday, Dec 23	Tuesday, Dec 24	Wednesday, Dec 25
Geomagnetic Storms	Unsettled (Max Kp = 3)	Unsettled (Max Kp = 3)	Quiet (Max Kp = 2)
Solar Radiation Storm (SI-S5)	10%	10%	10%
Radio Blackout (R1-R2)	65%	65%	65%
Radio Blackout (R3-R5)	10%	10%	10%



**Space Weather Storm Scales** 

**Latest 3-Day Space Weather Forecast** 

Updated SDO/HMI imagery from NASA is currently unavailable.



Weather "Threat" Matrix for FEMA Region VI				
Color	Definition	Criteria	Example(s)	
Green	Little to None Safety: Rarely a Direct Threat to Life and Property Impact Potential: Typically Results in Little Inconvenience to Daily Routines	Severe: Marginal Risk from SPC Flooding: Minor flooding expected over localized areas Tropical: None Fire Weather: No Watches/Warnings, fuel moisture above 10% or green up active	Thunderstorms expected over LA this afternoon; a few may produce winds to knock down a few trees  Something that happens almost every day in a particular season such as seabreeze storms in coastal TX	
Yellow	Minor Safety: Rarely a Direct Threat to Life and Property Impact Potential: Typically Results in Some Inconvenience to Daily Life	Severe: Slight Risk from SPC Flooding: Nuisance flooded expected for a widespread area, or Minor flooding expected over isolated areas Tropical: A weak tropical wave expected to move towards or near any coastline Fire Weather: Red Flag Watches/Warnings and/or SPC outlines enhanced or critical fire outlook	<ul> <li>2-3 inches of rainfall expected over central AR today and tonight; some mino (brief) street flooding possible</li> <li>Scattered severe storms possible, one or two tornadoes expected, along with reports of strong winds/wind damage and ~1" hail</li> </ul>	
Orange	Moderate Safety: Often Threatening to Life and Property, Some Damage Unavoidable Impact Potential: Typically Results in Minor Disruption to Daily Life	Severe: Enhanced Risk from SPC Flooding: Minor flooding expected over a widespread area (including urban locations), or Moderate flooding expected over isolated areas Tropical: A Tropical Storm expected to move towards or near any coastline Fire: Critical fire outlook for more than 2 consecutive days, Warnings for 2 or more consecutive days, D3-D4 drought conditions	<ul> <li>A snow/sleet mix is expected to move through or near the DFW area tomorrow morning; travel impacts likely</li> <li>Numerous severe storms possible, a few tornadoes possible along with several reports of wind damage along with damaging hail</li> <li>Some large fires reported, burn bans advertised, critical conditions expected</li> </ul>	
Red	Major Safety: Extensive Property Damage Likely, Life Saving Actions Also will be Needed Impact Potential: Will likely result in Large Disruption to Daily Life	Severe: Moderate Risk from SPC Flooding: Moderate flooding expected over a widespread area (including urban locations) Tropical: A Hurricane expected to move towards or near any coastline Fire: Large areas of critical conditions for 2 or more days, Warnings for 3 or more days, Severe to extreme drought	<ul> <li>A Category 1 hurricane will be moving towards the NW Gulf in the next few days</li> <li>Widespread severe storms likely, strong tornadoes, widespread wind damage, and destructive hail</li> <li>Large fires ongoing throughout the area with critical fire weather conditions expected to continue</li> </ul>	
Purple	Extreme Safety: Property Damage Unavoidable, Immediate Action to Save Life will be Needed Impact Potential: Typically Results in Long-Lived Widespread Major Disruption to Daily Life	Severe: High Risk from SPC Flooding: Major flooding expected over a widespread area (including urban locations) Tropical: A Major Hurricane (Cat3 or greater) expected to move towards or near any coastline Fire: Large area of critical conditions for 2 or more days, Warnings for 3 or more days, Long term (months) of severe to extreme drought	<ul> <li>A Category 4 hurricane is headed towards the SE LA; major storm surge, flooding and damaging winds anticipated to begin tomorrow</li> <li>Widespread severe storms expected, tornado outbreak probable with long- lived, very widespread and particularly intense storms</li> </ul>	

Criteria for the color codes in this briefing is to the left, please provide any feedback to

sr-srh.roc@noaa.gov



#### **National Weather Service**

Southern Region Headquarters Regional Operations Center Fort Worth, TX



Phone: (682) 703-3747



Facebook: NWSSouthern



E-mail: sr-srh.roc@noaa.gov



**Twitter:** NWSSouthern



Web: www.weather.gov/srh