# Texas Division of Emerginal Shorman Hansford Ochitree Lipsconts Management Texas State Carson Company Compa





Monday, December 30th, 2024
As of 0900 CDT

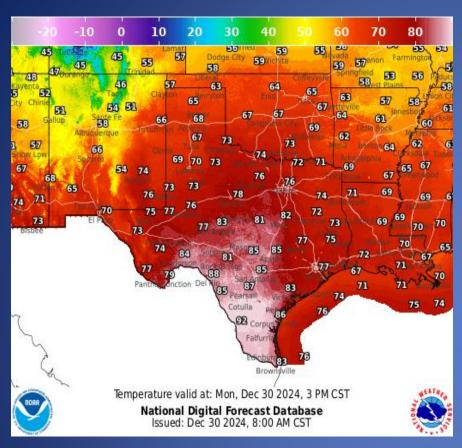
# Incidents Reported to the State Operations Center (last 24 hours)

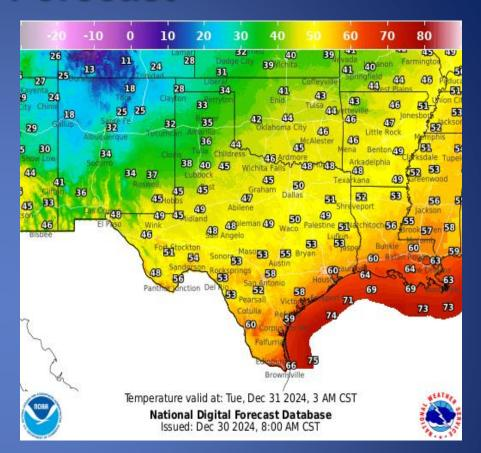
DATE	SUBJECT	LOCATION
12/29/24	Update of Tornado Damage	Montgomery County
12/29/24	Initial Report of a Boil Water Notice	Brazoria County

# Informational Products Distributed by the State Operations Center

DATE	SUBJECT	
12/29/24	NWS Houston/Galveston: Public Information Statement	
12/29/24	NWS Amarillo: Critical Fire Weather Conditions Possible	
12/29/24	Flags lowered to half-staff through Jan 29, 2025, for President Jimmy Carter	
12/29/24	NWS Houston/Galveston: Public Information Statement	
12/30/24	Texas A&M Forest Service: Texas Fire Potential Update	
12/30/24	NWS Austin/San Antonio: Red Flag Warning Today	
12/30/24	Daily NWS Threat Brief for FEMA Region 6	
12/30/24	NWS El Paso, TX/Santa Teresa, NM: Weather Hazards Outlook	

### Weather Forecast

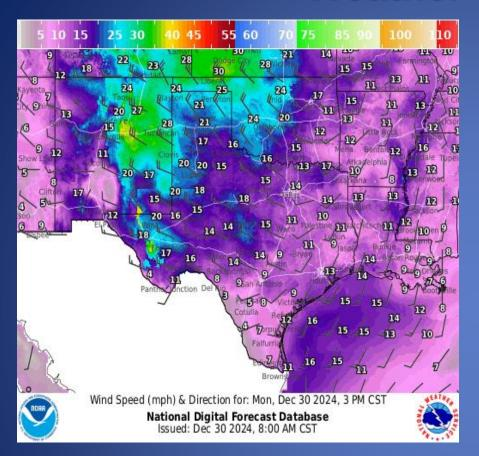


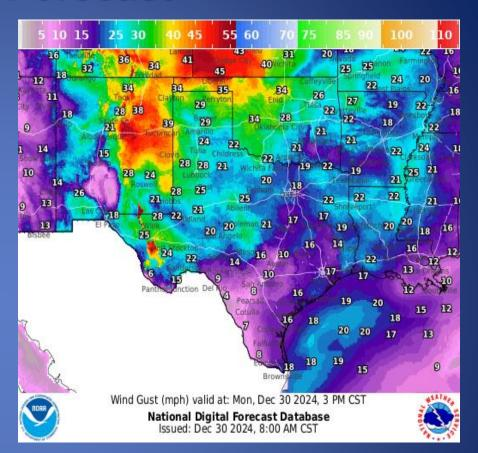


Highs

Lows

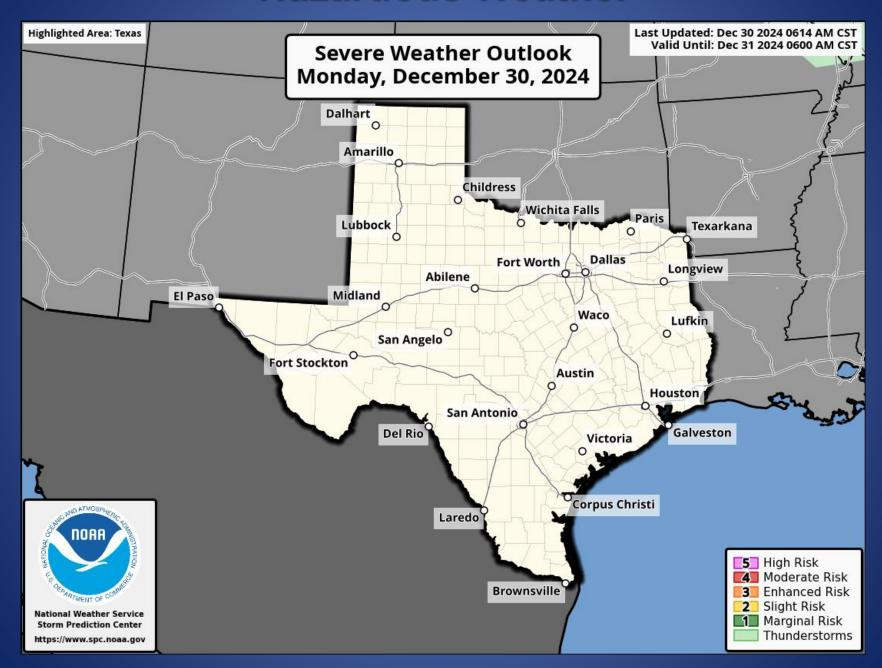
#### Weather Forecast

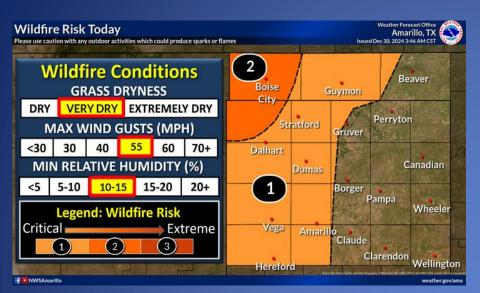




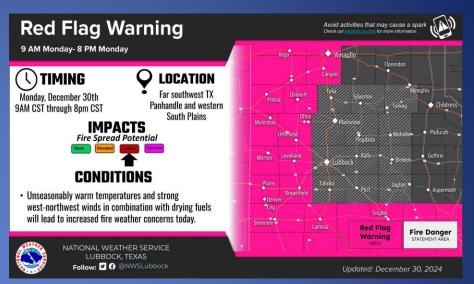
Wind Speeds

Gusts

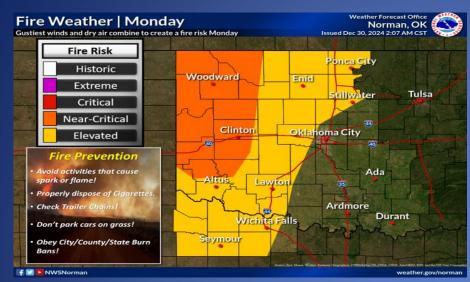




Critical fire weather conditions are forecast across the western Panhandles today. Changes have been made to the previous forecast because lower wind speeds and higher RH values are expected for the eastern Panhandles. Even still, elevated conditions exist in those areas. Take precautions to prevent fire starts throughout the whole area!



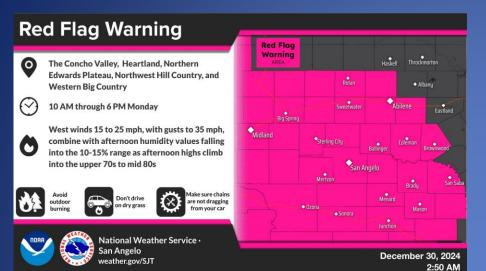
A Red Flag Warning is in effect for the western South Plains and far SW TX Panhandle today. WNW sustained winds of 20-30 mph with gusts up to 40 to 45 mph are expected.



Elevated to near critical fire weather conditions will be possible this afternoon across portions of OK and western north TX.



A Red Flag Warning is in effect for the western South Plains and far SW TX Panhandle today. WNW sustained winds of 20-30 mph with gusts up to 40 to 45 mph are expected.



Warm temperatures, low humidity, and gusty winds will combine to produce the potential for dangerous fire weather conditions across portions of the area for this morning into the afternoon.

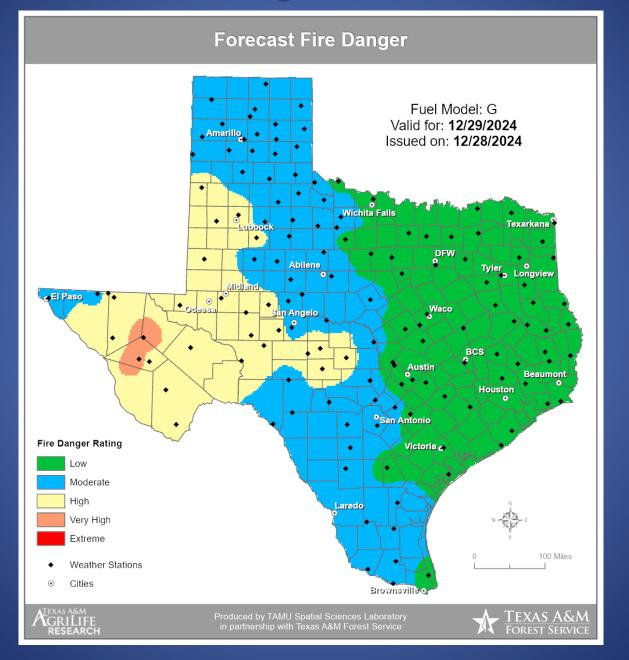


A Red Flag Warning is in effect from 8 AM CST /7 AM MST/ to 8 PM CST /7 PM MST/ Monday for West Texas and Southeast New Mexico.

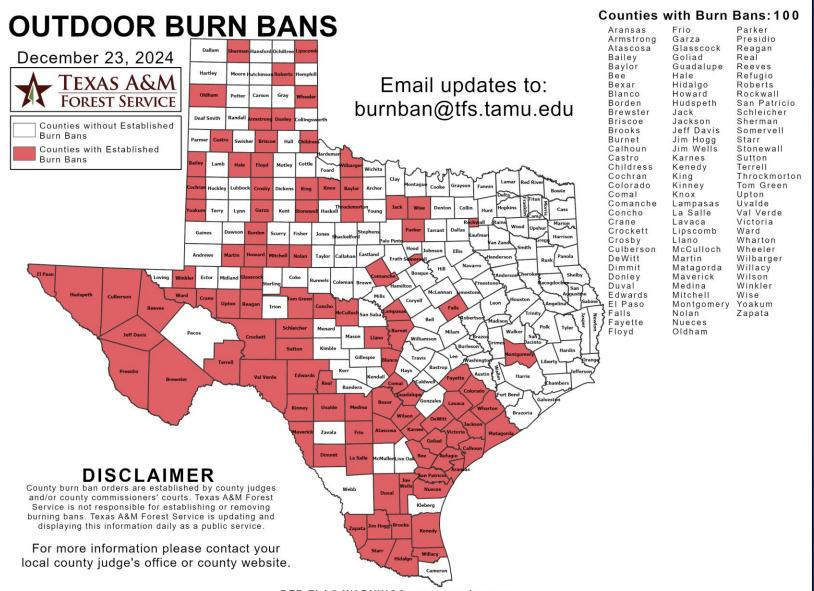
# Weather Warnings/Advisories Issued

DATE	WARNING TYPE	LOCATION
12/29/24	High Wind Warning	Culberson County

## **Fire Danger Forecast**

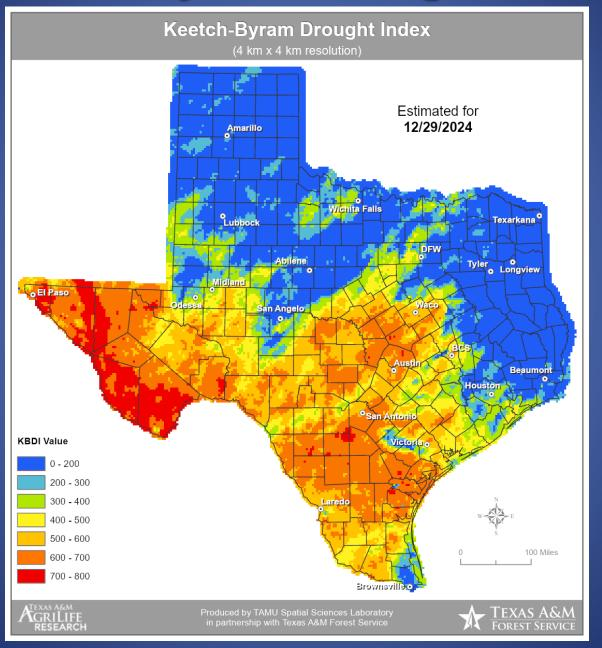


#### **Burn Ban**



RED FLAG WARNINGS: www.weather.gov Additional map formats available at https://tfsweb.tamu.edu/Burnbans/

# **Keetch-Byram Drought Index**



# Fire Weather Warnings/Watches/Statements

DATE	WARNING TYPE	LOCATION
12/29/24	Red Flag Warning	Andrews, Bailey, Borden, Brewster, Brown, Castro, Cochran, Coke, Coleman, Concho, Crane, Crockett, Culberson, Dallum, Dawson, Deaf Smith, Ector, Fisher, Gaines, Glasscock, Hartley, Hockley, Howard, Irion, Jeff Davis, Jones, Kimble, Lamb, Loving, Martin, Mason, McColloch, Menard, Midland, Mitchell, Moore, Nolan, Oldham, Parmer, Pecos, Potter, Presidio, Randall, Reagan, Reeves, Runnels, San Saba, Schleicher, Scurry, Sherman, Sterling, Sutton, Taylor, Terrell, Terry, Tom Green, Upton, Ward, Winkler and Yoakum Counties
12/30/24	Fire Danger Statement	Archer, Armstrong, Baylor, Bell, Bosque, Briscoe, Carson, Clay, Collingsworth, Comanche, Coryell, Crosby, Dickens, Donley, Eastland, Erath, Floyd, Foard, Garza, Gray, Hale, Hall, Hamilton, Hansford, Hardeman, Haskell, Hemphill, Hood, Hutchinson, Kent, Knox, Lampasas, Lipscomb, Lubbock, Lynn, McLennan, Mills, Motley, Ochiltree, Roberts, Shackelford, Somervell, Swisher, Throckmorton, Wheeler, Wichita and Wilbarger Counties

# Fire Weather Warnings/Watches/Statements

DATE	WARNING TYPE	LOCATION
12/30/24	IREC Flac Warning	Callahan, Edwards, Gillespie, Kerr, Llano, Real and Val Verde Counties

### Fire Activity (\*Last 24 Hours)

Report of 593 (No Change) fires and 1,282,873 (No Change) acres have been burned this year. There are 100 (No Change) counties with burn bans. The Keetch–Byram Drought Index list contains 100 (+2) counties with an average over 400.



### **Training**

DATES		TITLE	COURSE	LOCATION
12/30/24	12/31/24	Planning Emergency Operations	L-103	San Antonio

# **Statewide Significant Events**

DATES		LOCATION	EVENT
12/01/24	12/31/24	Hidalgo	Festival of Lights