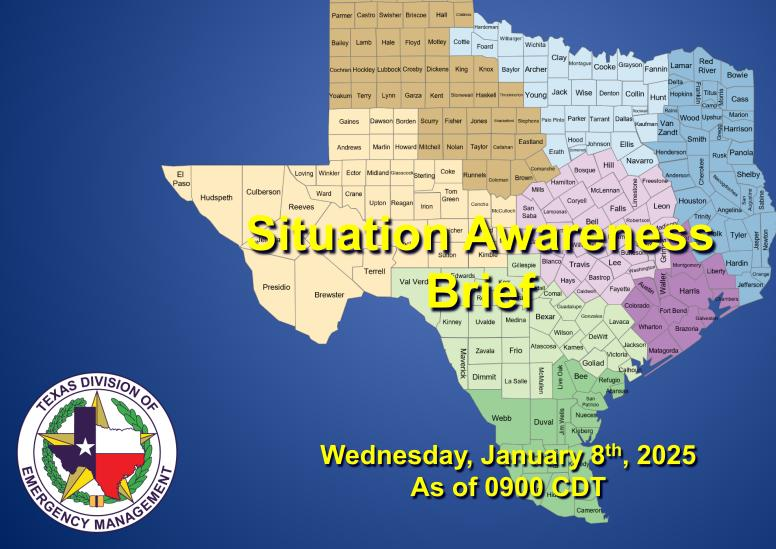
# Texas Division of Eme Datam Harring Shorman Hansford Ochitree Lyscome Management Texas Stare Filter Carson Control Control Texas Stare Filter Carson Control Control Control Control Control Control



## Incidents Reported to the State Operations Center (last 24 hours)

DATE	SUBJECT LOCATION		
01/07/25	PLB Incident #0183 Opened	Goliad County	
01/07/25	Initial Report of a Boil Water Notice	Brazoria County	
01/07/25	Initial Report of a Boil Water Notice	Polk County	
01/07/25	Final Report of a Boil Water Notice	Panola County	
01/07/25	Initial Report of a Boil Water Notice	Matagorda County	
01/07/25	Final Report of a Boil Water Notice	Brazoria County	
01/07/25	PLB Incident #0183 Closed	Goliad County	
01/07/25	Initial Report of the Kelsey Bass Fire	Brooks County	
01/07/25	Update Report of the Kelsey Bass Fire	Brooks County	
01/07/25	Initial Report of the Keeting Fire	Bee County	
01/08/25	Update Report #5 of a Water Shortage	Karnes County	

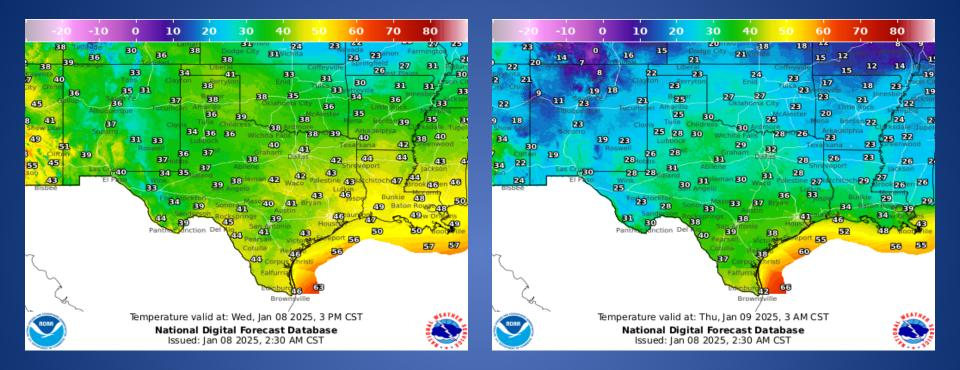
# Informational Products Distributed by the State Operations Center

DATE	SUBJECT	
01/07/25	NWS Fort Worth: Winter Weather Wednesday Night Through Friday Morning	
01/07/25	NWS Austin/San Antonio: Cold Continues with Winter Weather Potential	
01/07/25	NWS Houston/Galveston: Winter Weather Potential Briefing - 2PM	
01/07/25	NWS Brownsville: Cold Weather Continues   Beach Hazards, Marine Hazards, and Precipitation	
01/07/25	NWS Lake Charles, LA: Cold and Heavy Rain Update	
01/07/25	NWS Midland/Odessa: Jan 7 NWS Midland Winter Weather Briefing	
01/08/25	NWS Austin/San Antonio: Continued Cold; Low Potential for Winter Weather	
01/08/25	NWS Lake Charles, LA Cold and Heavy Rain Update (Expanded information from above update)	
01/08/25	NWS El Paso, TX/Santa Teresa, NM: Situational Awareness Briefing for Winter Weather Today through Friday	
01/08/25	Daily NWS Threat Brief for FEMA Region 6	
01/08/24	NWS Shreveport, LA: Winter Storm Warning Now in Effect for Northeast Texas	
01/08/24	NWS Houston/Galveston: Increasing Rain Chances Thu-Fri   Hazardous Marine Conditions Persist	

# Informational Products Distributed by the State Operations Center

DATE	SUBJECT
01/08/25	NWS Midland/Odessa: Weather Update 01-08-2025

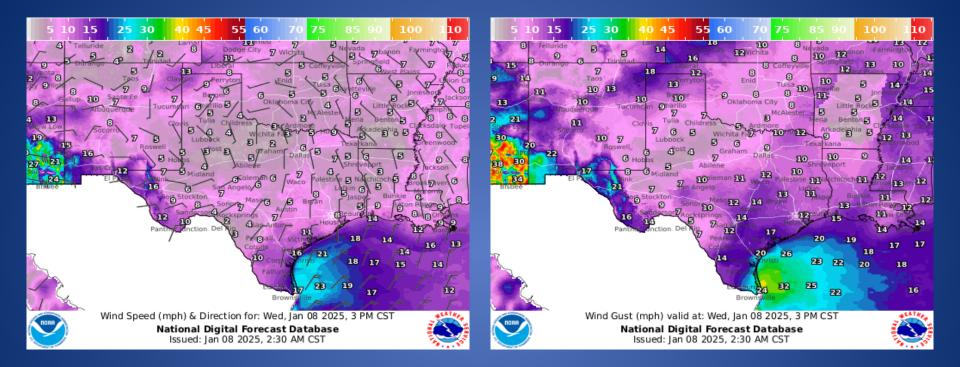
#### **Weather Forecast**



Highs

Lows

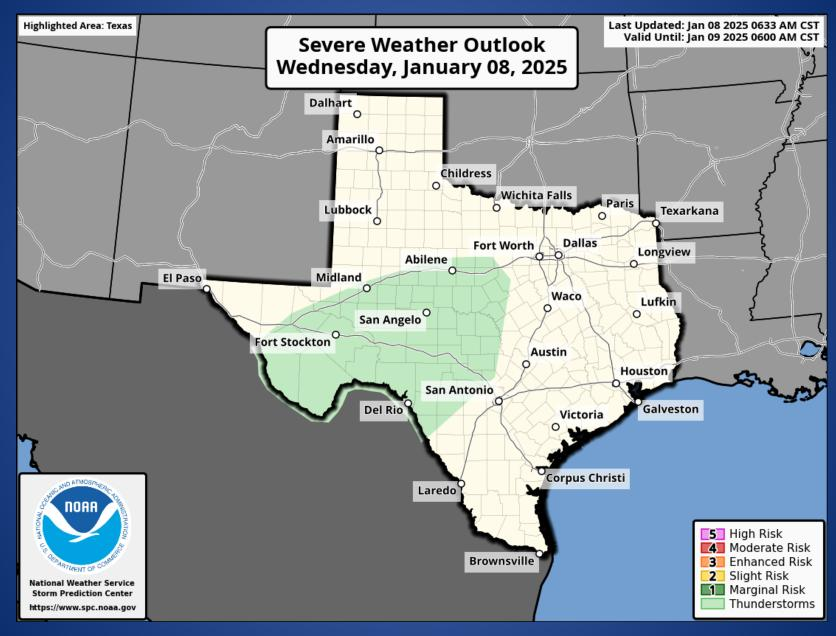
#### Weather Forecast



#### Wind Speeds




#### **Hazardous Weather**



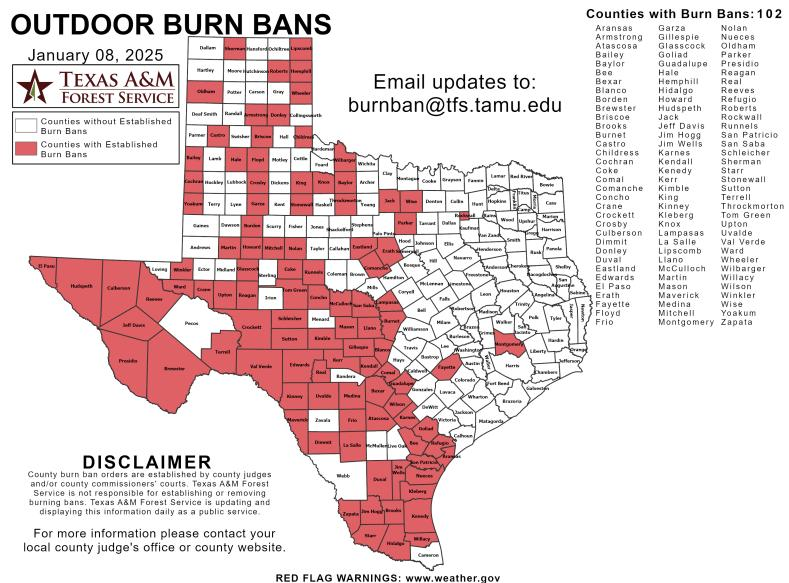
# Weather Warnings/Advisories Issued

DATE	WARNING TYPE	LOCATION	
01/07/25	Flood Warning	Neches River near Diboll affecting Angelina, Houston, Polk, Trinity, and Tyler Counties	
01/08/25	High Wind Warning	Culberson County	
01/08/25	Winter Storm Warning	Bowie, Camp, Cass, Franklin, Marion, Morris, Red River, Titus, Upshur, and Wood Counties	
01/08/25	Winter Storm Warning	Collin, Cooke, Dallas, Delta, Denton, Fannin, Grayson, Hopkins, Hunt, Lamar, Parker, Rockwall, Tarrant, and Wise Counties	

#### **Fire Danger Forecast**

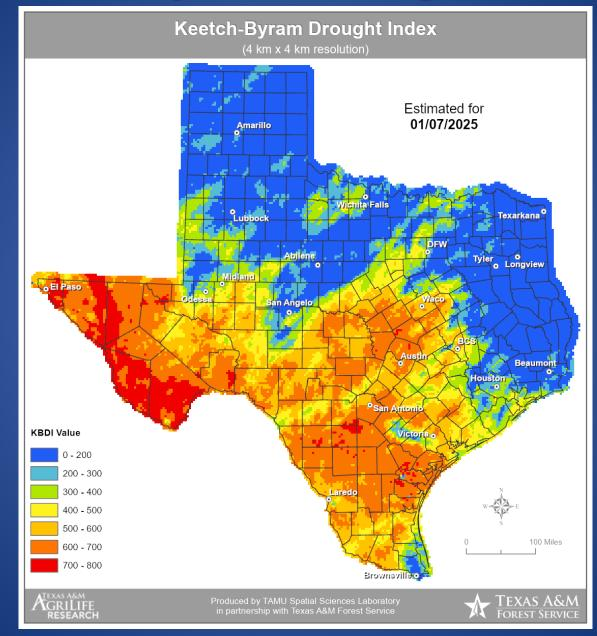


#### **Burn Ban**



Additional map formats available at https://tfsweb.tamu.edu/Burnbans/

# **Keetch-Byram Drought Index**



## Fire Activity (\*Last 24 Hours)

Report of 2 (No Change) fires and 145 (No Change) acres have been burned this year. There are 102 (+1) counties with burn bans. The Keetch–Byram Drought Index list contains 100 (No Change) counties with an average over 400.



# Training

DATES		TITLE	COURSE	LOCATION
01/06/25	01/09/25	Instructional Presentation and Evaluation Skills	L-141	San Antonio
01/06/25	01/10/25	All-Hazards Incident Management O-30		El Paso
01/07/25	01/10/25	Debris Management G-202		Austin
01/07/25	01/09/25	Intermediate Incident Command System for Expanding Incidents	G-300	Lubbock
01/08/25	01/10/25	Intermediate Incident Command System for Expanding Incidents	G-300	Houston
01/08/25	01/10/25	Intermediate Incident Command System for Expanding Incidents (Different Location)	G-300	Houston