# Texas Division of Eme Balam Hersford Ochifree Lpsont Management Texas Size Her Carson Of Meeter Texas Size Her Carson Of Meeter Texas Size Her Carson Of Meeter Deter of Meeter Of Meeter Of Meeter



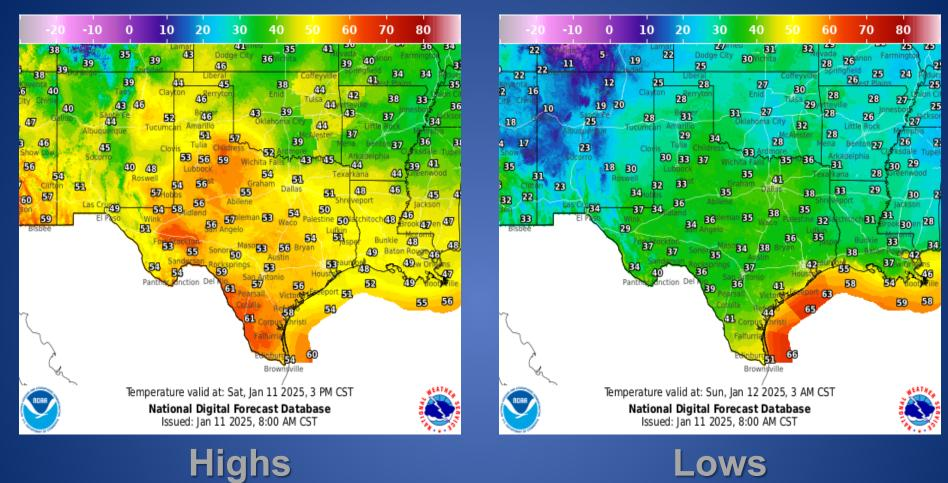
# Incidents Reported to the State Operations Center (last 24 hours)

DATE	SUBJECT	LOCATION	
01/10/25	Update Report of a Boil Water Notice	Calhoun County	
01/10/25	Final Report of a Water Shortage in the City of Kenedy	Karnes County	
01/10/25	Final Report of a Boil Water Notice	Brazoria County	
01/10/25	Update Report #2 of the Boil Water Notice	Calhoun County	
01/10/25	Initial Report of a Road Closure (IH 45)	Montgomery County	

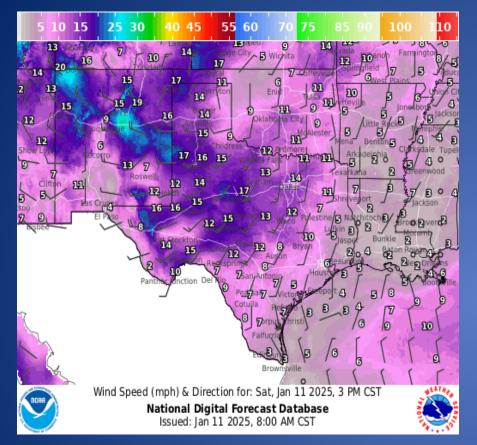
# Informational Products Distributed by the State Operations Center

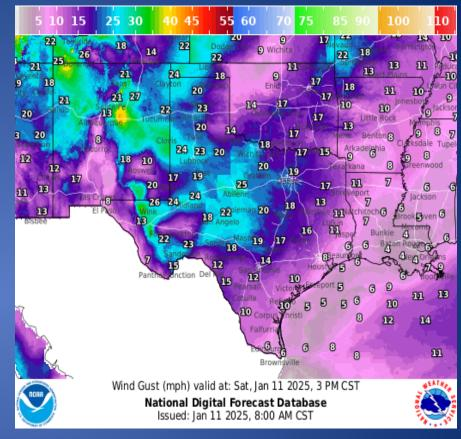
DATE	SUBJECT
01/10/25	NWS Fort Worth: Winter Weather Ending This Morning But Travel Impacts Continue
01/10/25	NWS EI Paso, TX/Santa Teresa, NM: Weather Briefing for Cold Temperatures
01/10/25	Texas A&M Forest Service: Texas Fire Potential Update
01/10/25	NWS Houston/Galveston: Public Information Statement - Preliminary Highest Wind Gusts and Rainfall Totals
01/11/25	NWS Shreveport, LA: Public Information Statement for North-East and East Texas
01/11/25	Daily NWS Threat Brief for FEMA Region 6

# **Weather Forecast**



# **Weather Forecast**

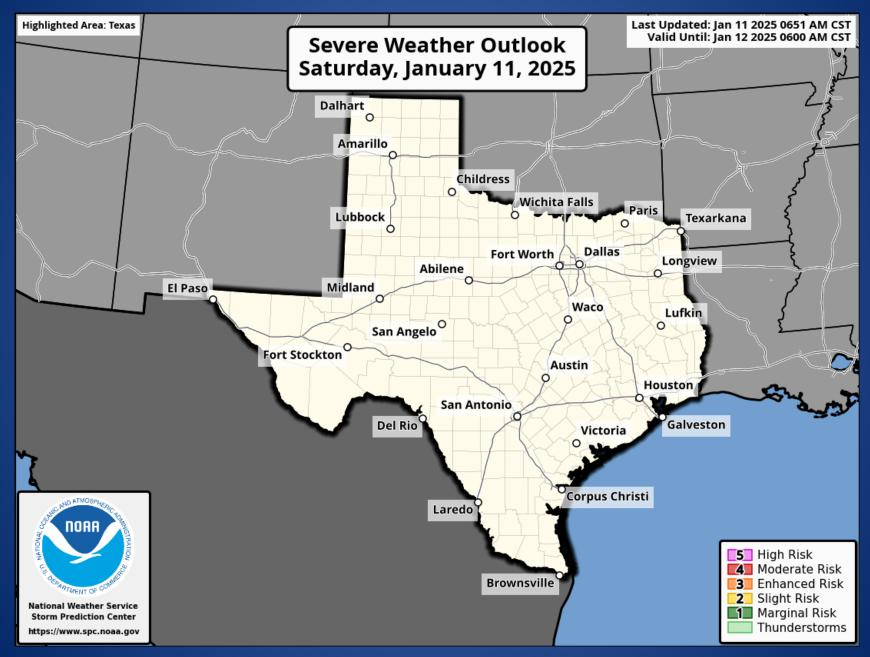




Gusts

### Wind Speeds

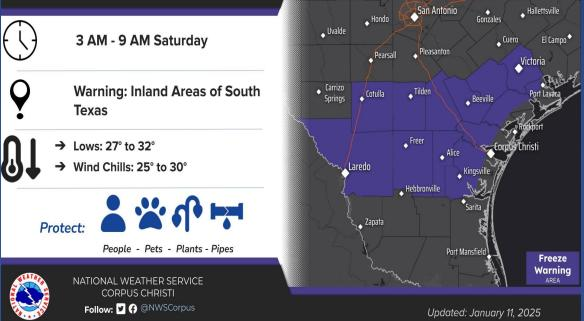
# **Hazardous Weather**



# **Hazardous Weather**

Latest info at weather.gov/corpuschristi

#### Freeze Warning Freeze Watch

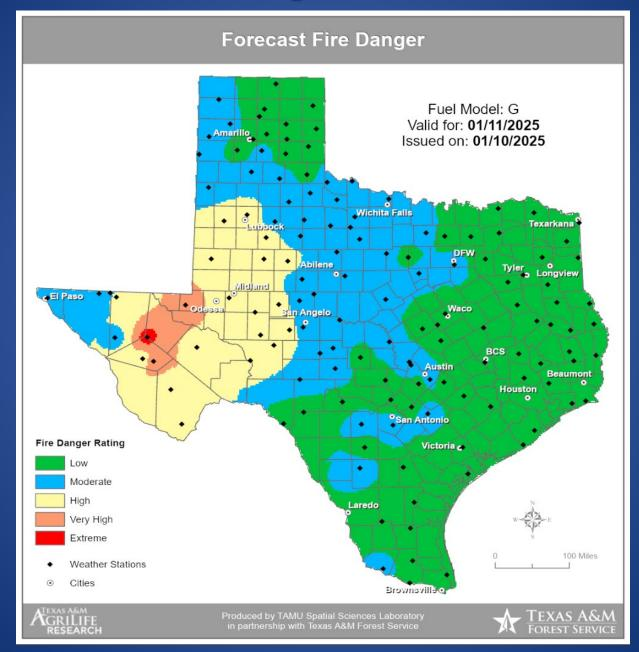


A Freeze Warning is in effect from 3 AM until 9 AM Saturday for the inland areas of South Texas. Lows are expected to drop to 27-32 degrees. Take action to protect your people, pets, plants, and pipes.

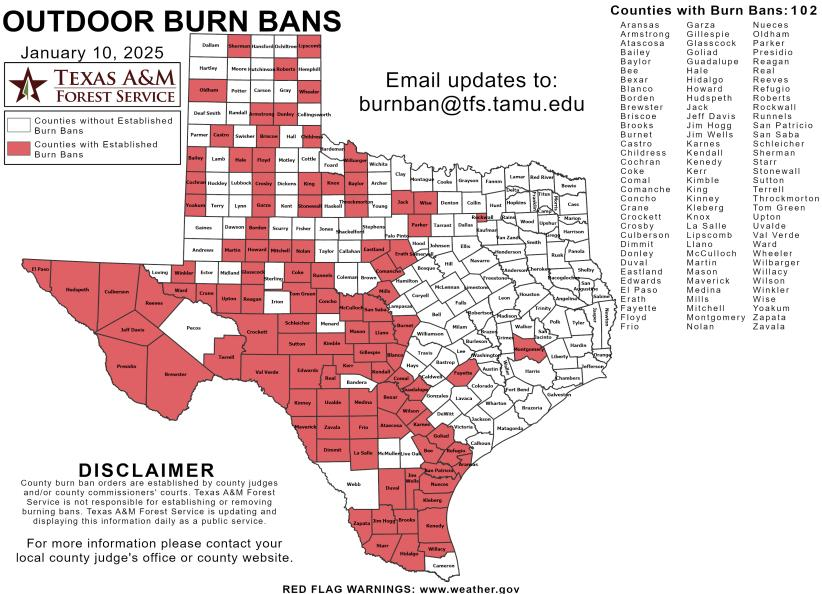
# Weather Warnings/Advisories Issued

DATE	WARNING TYPE	LOCATION	
01/10/25	Flood Warning	Hunt and Rockwall Counties	

# **Fire Danger Forecast**

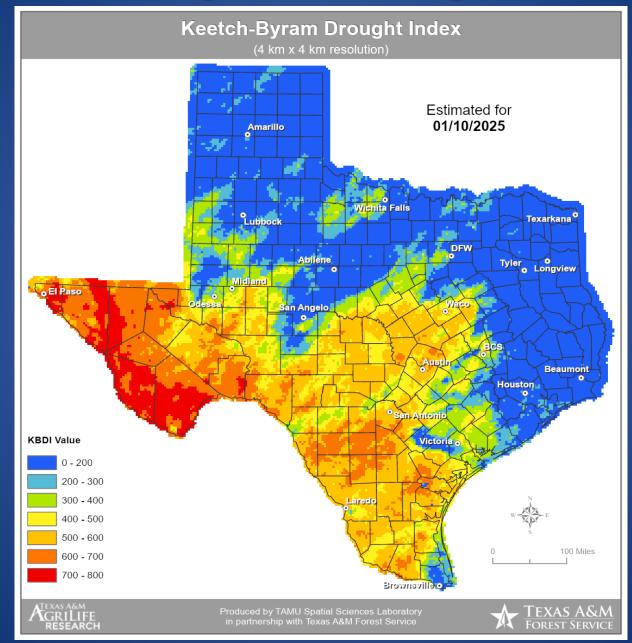


# **Burn Ban**



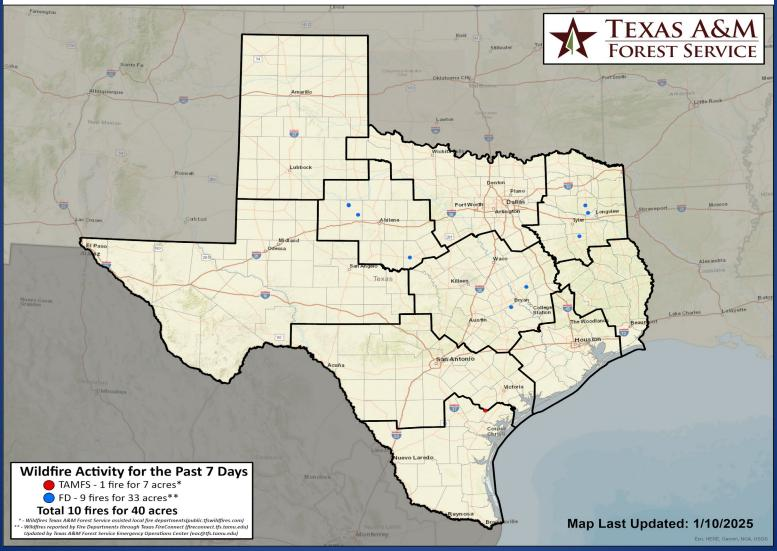
Additional map formats available at https://tfsweb.tamu.edu/Burnbans/

# **Keetch-Byram Drought Index**



# Fire Activity (\*Last 24 Hours)

Report of 1 (No Change) fires and 90 (No Change) acres have been burned this year. There are 102 (no change) counties with burn bans. The Keetch–Byram Drought Index list contains 79 (-21) counties with an average over 400.



# Training

DATES		TITLE	COURSE	LOCATION
01/10/25		Community Emergency Response Team Basic Training	G-317	Leander