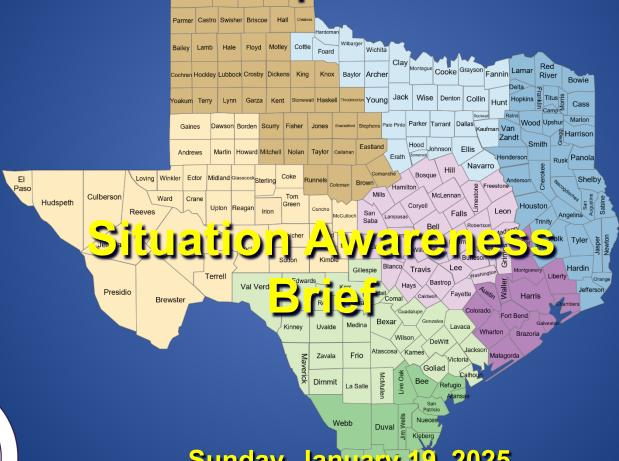
# Texas Division of Emerginal Shorman Hansford Ochittee Lipscomb Management Texas State Component Carson Component Ca





Sunday, January 19, 2025
As of 0900 CDT

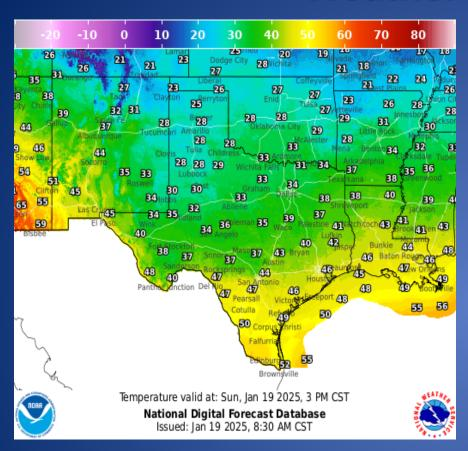
# Incidents Reported to the State Operations Center (last 24 hours)

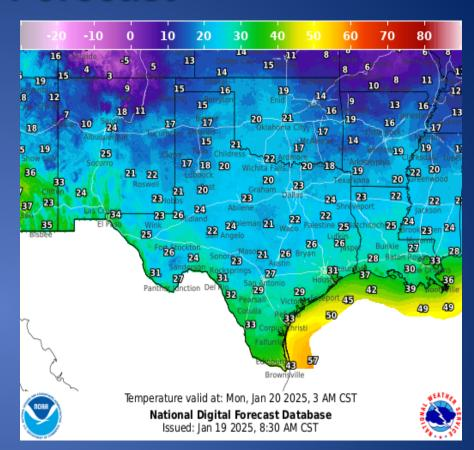
DATE	SUBJECT	LOCATION
01/18/25	Final Report of the Coyote Run Fire	Hockley County
01/18/25	Initial Report of the Brown 0173 Fire	Brown County
01/18/25	Final Report of the Mesquite Fire	Brown County
01/18/25	Initial Report of the CR 422 Brushfire	Wilson County
01/18/25	Initial Report of a Road Closure (US 59)	Jackson County
01/18/25	Update Report of a Road Closure (US 59)	Jackson County
01/19/25	Final Report of the CR 422 Brushfire	Wilson County
01/19/25	Final Report of a Road Closure (US 59)	Jackson County

# Informational Products Distributed by the State Operations Center

DATE	SUBJECT	
01/18/25	NWS Shreveport, LA: Cold Weather Advisory in Effect for Tonight	
01/18/25	NWS Brownsville: Very Cold Temperatures and Wind Chills   Monitoring Potentia for Wintry Precipitation   Marine/Beach Hazards	
01/18/25	NWS Midland/Odessa: Turning Windy and Colder This Evening with Light Snow North	
01/18/25	NWS Corpus Christi: Arctic Blast Update   January 18, 2025	
01/18/25	NWS Lake Charles, LA: Winter Storm and Extreme Cold SAT 01.18 Briefing	
01/19/25	Situation Report: Winter Precipitation Likely Monday Night/Tuesday	
01/19/25	NWS Austin/San Antonio: Situation Report: Winter Precipitation Likely Monday Night/Tuesday	
01/19/25	NWS Lake Charles, LA: Winter Storm and Extreme Cold This Week	
01/19/25	NWS Midland/Odessa: Extreme Cold Update	
01/19/25	NWS Houston/Galveston: Morning Update - Winter Storm	
01/19/25	Daily NWS Threat Brief for FEMA Region 6	
01/19/25	NWS Amarillo: Winter Weather Briefing	
01/19/25	NWS Corpus Christi: Arctic Blast Update	

#### Weather Forecast

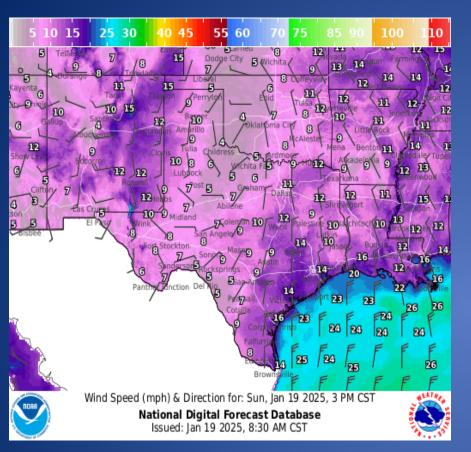


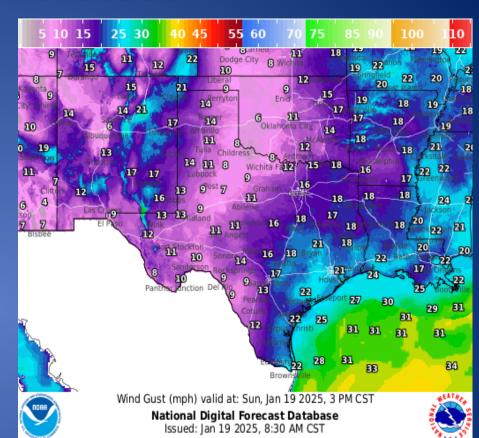


Highs

Lows

#### Weather Forecast

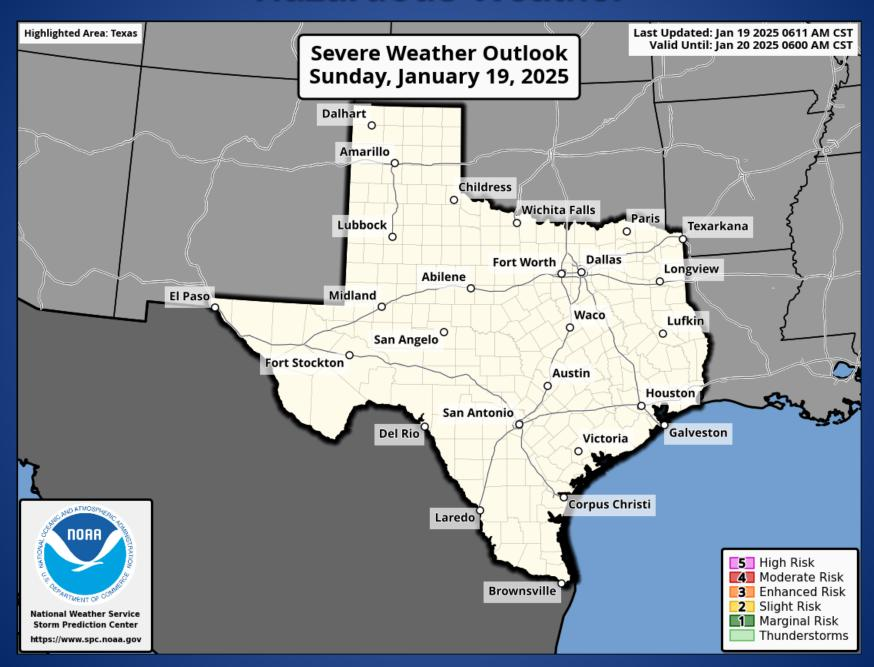




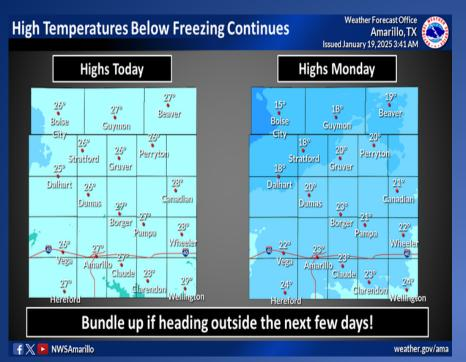
Wind Speeds

Gusts

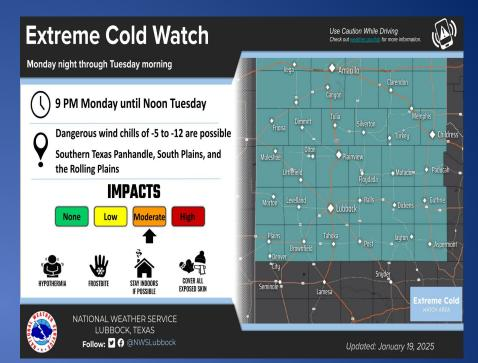
### **Hazardous Weather**



#### **Hazardous Weather**

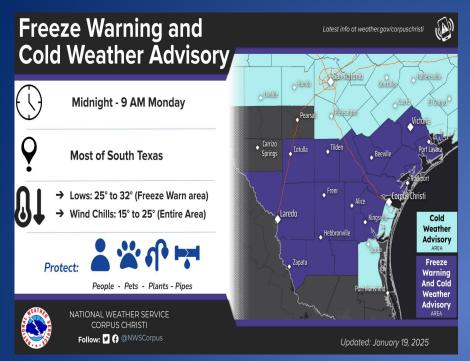


High temperatures over the next two days will remain below freezing across the Texas and Oklahoma Panhandles. A few areas may get close to freezing today, but that will be short lived if it does occur. Be prepared for these cold temperatures to continue into the next work week!



A reinforcing blast of arctic air Monday evening could create dangerously low wind chills of 5 below to 12 below. An Extreme Cold Watch is in effect for all of the South Plains, Rolling Plains and the far southern Texas Panhandle from Monday night through Tuesday morning. Have a plan to stay warm and limit your time outdoors!

#### **Hazardous Weather**



A freeze warning is in effect for most of South Texas tonight into Tuesday morning. Several hours of below freezing temperatures are expected. In addition, a cold weather advisory is in effect for wind chill values below 25.

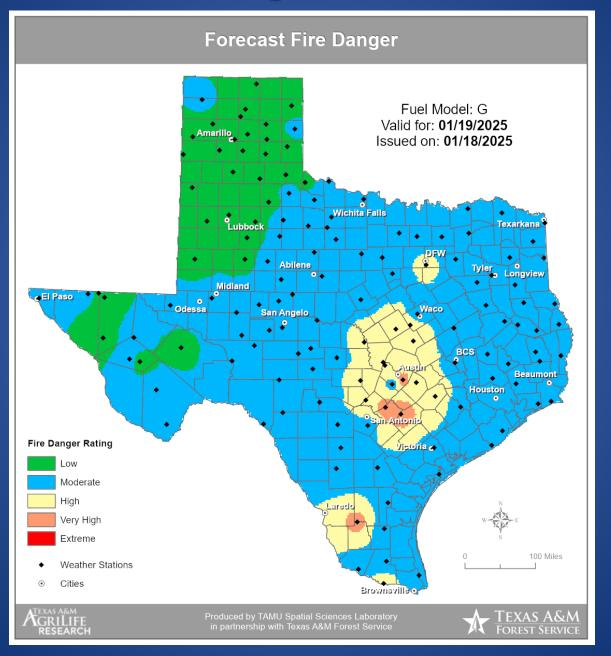


A Freeze Warning is in effect tonight into early tomorrow morning for portions of the Northern Ranchlands, where temperatures as low as 29 degrees are likely. A Cold Weather Advisory is in effect for portions of the Northern Ranchlands as well, as "feels like" temperatures will be in the low 20s.

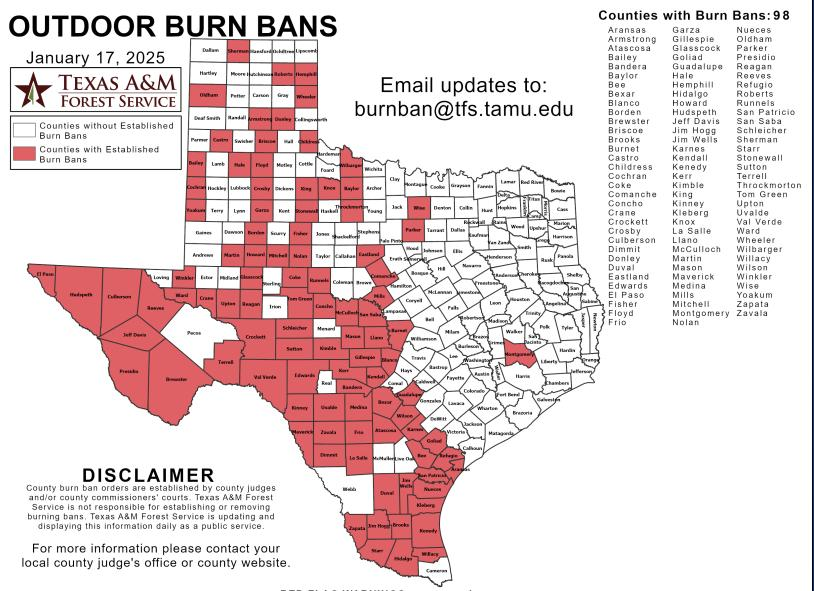
# Weather Warnings/Advisories Issued

DATE	WARNING TYPE	LOCATION	
01/18/25	High Wind Warning	Culberson County	
01/18/25	Blowing Dust Advisory	Brewster, Culberson, Jeff Davis, Presidio and Reeves Counties	
01/19/25	Extreme Cold Watch	Armstrong, Carson, Collingsworth, Donley, Gray, Hansford, Hemphill, Hutchinson, Lipscomb, Ochiltree, Roberts and Wheeler Counties	
01/19/25	Freeze Warning	Aransas, Bee, Brazos, Brooks, Burleson, Calhoun, Duval, Goliad, Grimes, Houston, Jim Hogg, Jim Wells, Kleberg, La Salle, Live Oak, Madison, McMullen, Nueces, Polk, Refugio, San Jacinto, San Patricio, Trinity, Victoria, Walker, Washington, Webb and Zapata Counties	

### **Fire Danger Forecast**

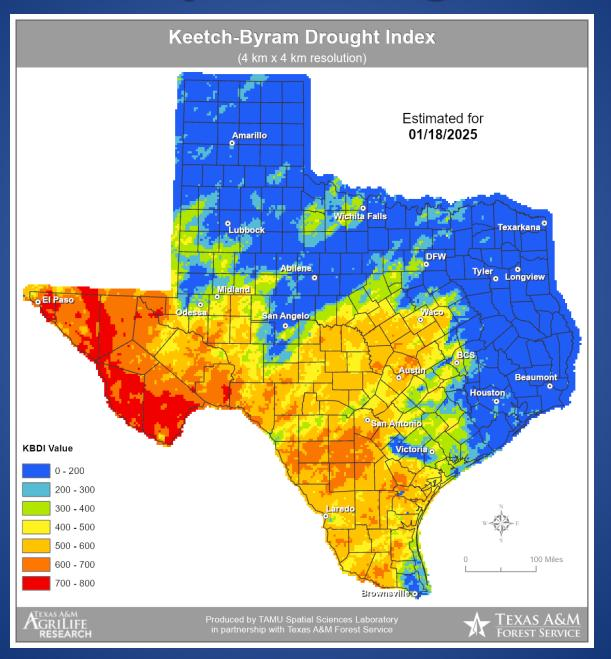


#### **Burn Ban**



RED FLAG WARNINGS: www.weather.gov Additional map formats available at https://tfsweb.tamu.edu/Burnbans/

# **Keetch-Byram Drought Index**

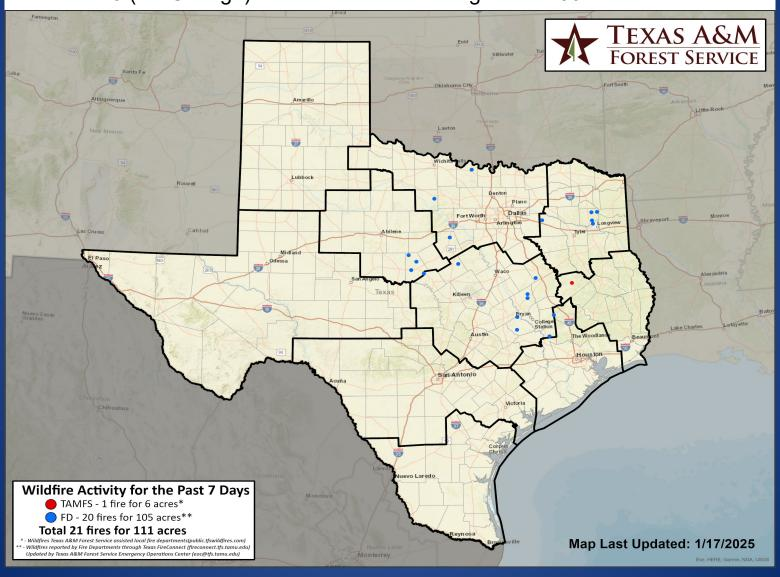


# Fire Weather Warnings/Watches/Statements

DATE	WARNING TYPE	LOCATION
01/19/25	Fire Danger Statement	Aransas, Bee, Brooks, Calhoun, Cameron, Goliad, Hidalgo, Jim Wells, Kleberg, Live Oak, Nueces, Refugio, San Patricio, Victoria, Atascosa, Bastrop, Bexar, Blanco, Burnet, Caldwell, Comal, DeWitt, Fayette, Gonzales, Guadalupe, Hays, Karnes, Kendall, Lavaca, Lee, Travis, Willacy, Williamson and Wilson Counties

### Fire Activity (\*Last 24 Hours)

Report of 4 (+1) fires and 109 (+6) acres have been burned this year. There are 98 (No Change) counties with burn bans. The Keetch–Byram Drought Index list contains 79 (No Change) counties with an average over 400.



## **Statewide Significant Events**

DATES		LOCATION	EVENT
01/17/25	02/08/25	Fort Worth	Fort Worth Stock Show and Rodeo