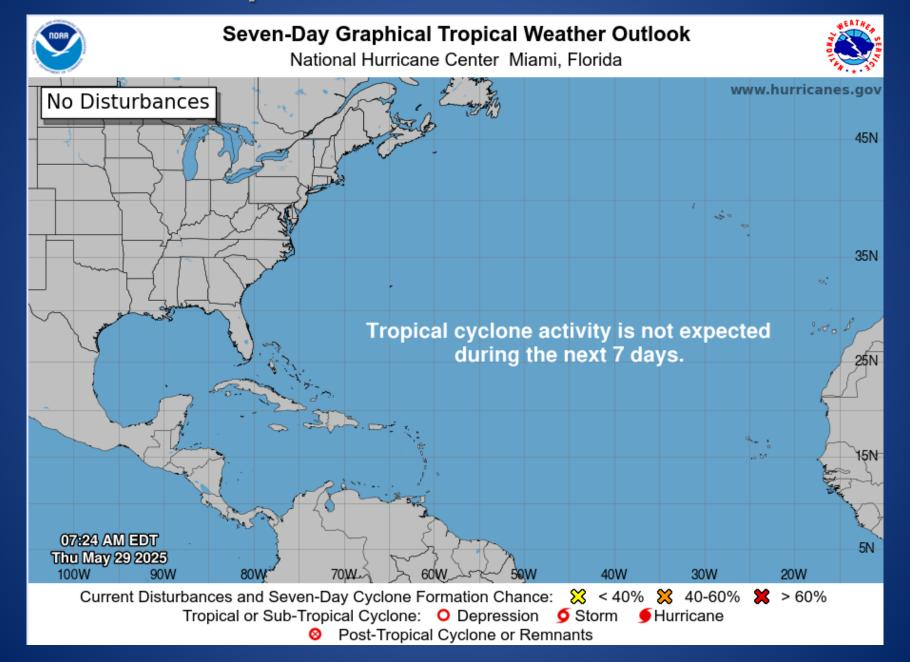
Texas Division of Emergency Homen Vanagement Texas State Copy Homen Rainfull Windstrong Country Copy Person Copy Person Copy Homen Rainfull Windstrong Copy Person Copy Pers



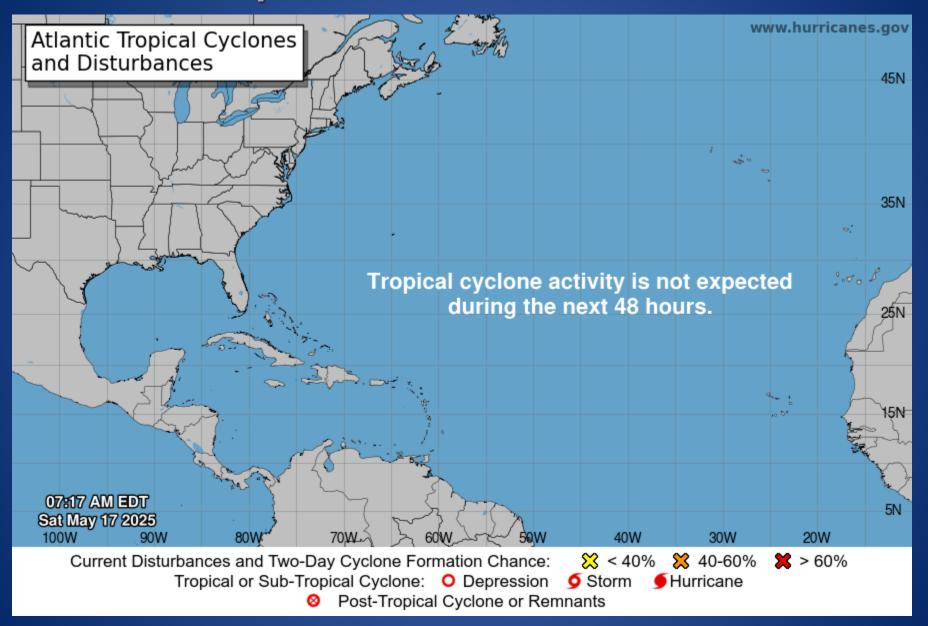


Thursday, Wlay 29th, 2025
As of 0900 C Conf

Tropical Weather Awareness



Tropical Weather Awareness



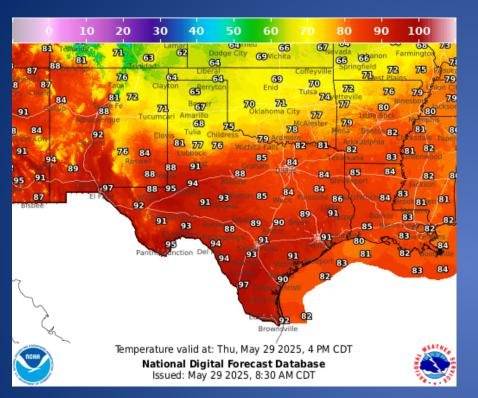
Incidents Reported to the State Operations Center (last 24 hours)

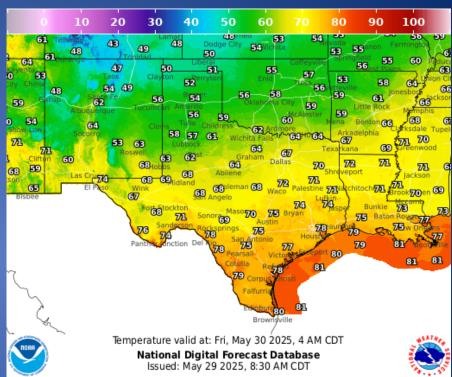
| DATE | SUBJECT | LOCATION |
|----------|---|-----------------|
| 05/28/25 | Final Report of a Structure Fire | Wilson County |
| 05/28/25 | Final Report of the Water Line Break | Coryell County |
| 05/28/25 | Final Report of the Boil Water Notice | Montague County |
| 05/28/25 | Initial Report of a Water Plant Power Issue | Harrison County |

Informational Products Distributed by the State Operations Center

| DATE | SUBJECT |
|----------|---|
| 05/28/25 | NWS Fort Worth: NWS Update: Strong to Severe Storms Likely This Afternoon/Evening |
| 05/28/25 | NWS Austin/San Antonio: NWS Update: Severe Storms possible again this afternoon and tonight |
| 05/28/25 | West Gulf FRC: Minor River Flooding Continues with More Rain on the Way |
| 05/28/25 | NWS Austin/San Antonio: Severe Thunderstorm Watch for the Hill Country/northern I-35 corridor |
| 05/29/25 | NWS Austin/San Antonio: Complex of Storms Late Thursday Night/Early Friday |
| 05/29/25 | NWS El Paso, TX/Santa Teresa, NM: Weather Hazards Outlook |
| 05/29/25 | Daily NWS Threat Brief for FEMA Region 6 |
| 05/29/25 | NWS Lake Charles, LA: From Stormy to Steady: Change Is Coming |

Weather Forecast

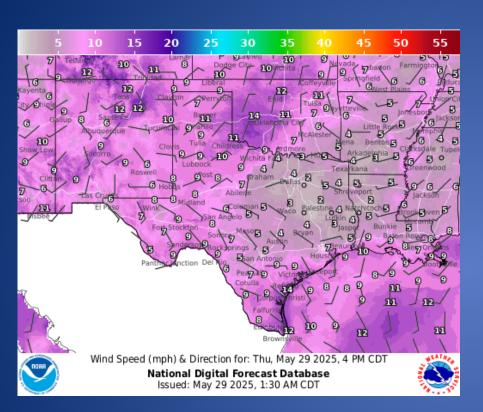


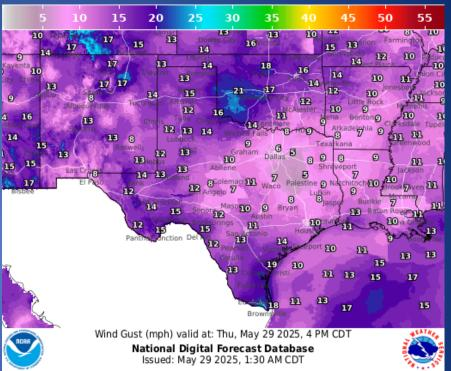


Highs

Lows

Weather Forecast

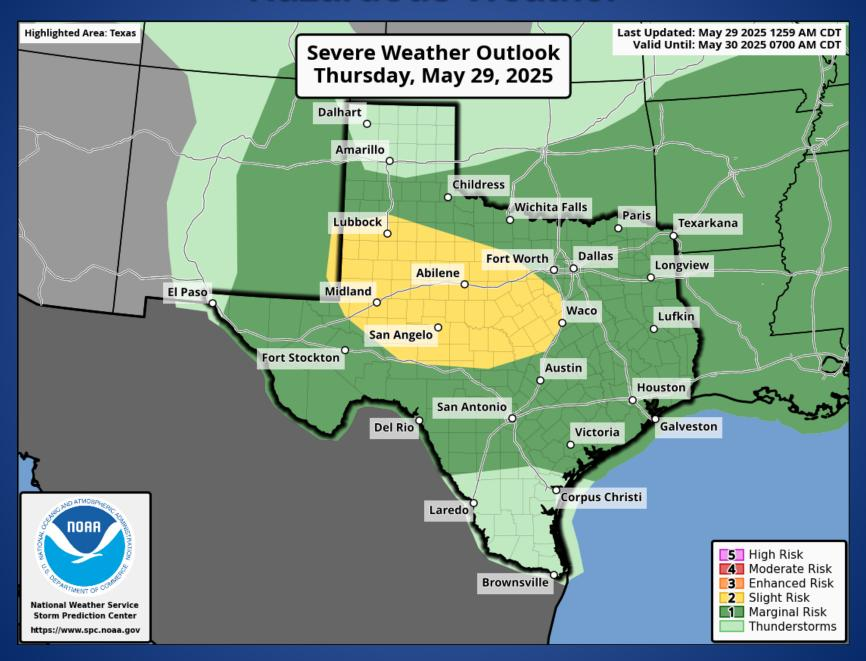




Wind Speeds

Gusts

Hazardous Weather



Weather Advisory/Statement/Watch/Warning Issued

| DATE | WARNING TYPE | LOCATION |
|----------|--------------------------------|--|
| 05/28/25 | Airport Weather Warning | Travis County |
| 05/28/25 | Flash Flood Warning | Bandera, Bexar, Comal, Guadalupe, Kendall, Kerr, and Medina Counties |
| 05/28/25 | Flood Warning | Angelina, Denton, Henderson, Leon, Limestone, Navarro, Polk, Robertson, Trinity, and Wise Counties |
| 05/28/25 | Severe Thunderstorm Warning | Bastrop, Brown, Burnet, Caldwell, Callahan, Carson, Coleman, Coryell, Dallam, Gray, Hamilton, Hansford, Hemphill, Hutchinson, Lampasas, Lipscomb, Llano, McCulloch, Mills, Ochiltree, Roberts, Robertson, San Saba, Sherman, Travis, and Williamson Counties |
| 05/28/25 | Special Marine Warning | Galveston County |
| 05/28/25 | Tornado Warning | Lipscomb County |
| 05/28/25 | Flood Advisory | Brazoria, Fort Bend, Freestone, Galveston, Harris, Limestone, Travis, and Williamson Counties |
| 05/28/25 | Tornado Watch | Hansford, Hemphill, Hutchinson, Lipscomb, Ochiltree, and Roberts Counties |

Weather Advisory/Statement/Watch/Warning Issued

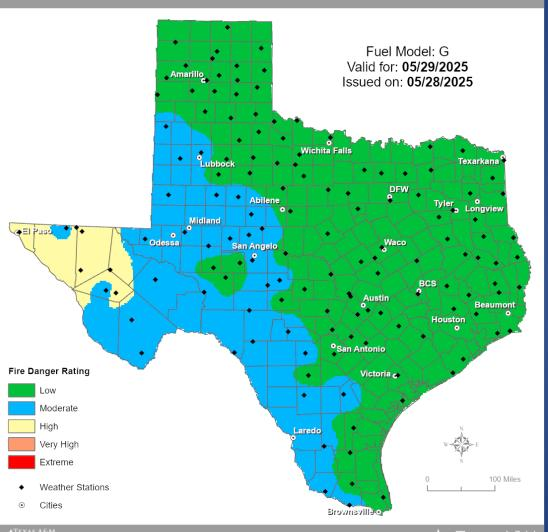
| DATE | WARNING TYPE | LOCATION | |
|----------|-----------------------------------|---|--|
| 05/28/25 | Severe Thunderstorm Watch | Bell, Blanco, Bosque, Brown, Burnet, Caldwell, Callahan, Coleman, Comanche, Concho, Coryell, Dallam, Eastland, Erath, Falls, Fayette, Gillespie, Gonzales, Hamilton, Hartley, Hays, Hill, Kendall, Kerr, Kimble, Lampasas, Llano, Mason, McCulloch, McLennan, Menard, Milam, Mills, Moore, Palo Pinto, Runnels, San Saba, Schleicher, Sherman, Stephens, Sutton, Tom Green, Travis, and Williamson Counties | |
| 05/28/25 | Special Weather Statement | Bastrop, Bell, Brazoria, Brazos, Brewster, Brown, Caldwell, Callahan, Carson, Chambers, Coleman, Comanche, Dallam, Deaf Smith, Duval, Fort Bend, Galveston, Gray, Grimes, Hamilton, Hansford, Harris, Hartley, Hemphill, Hutchinson, Jasper, Jeff Davis, Jefferson, Lipscomb, Madison, Montgomery, Moore, Newton, Ochiltree, Oldham, Orange, Potter, Presidio, Randall, Roberts, San Saba, Shackelford, Sherman, Walker, Waller, and Wheeler Counties | |
| 05/29/25 | Severe Thunderstorm Warning | Clay, Gray, Hemphill, Roberts, and Wheeler Counties | |
| 05/29/25 | Special Weather Statement | Clay, Duval, Hemphill, Jim Wells, Kleberg, Nueces, San Patricio, and Wheeler Counties | |

Weather Advisory/Statement/Watch/Warning Issued

| DATE | WARNING TYPE | LOCATION |
|----------|--------------|--|
| 05/29/25 | Dense Fog | Collin, Cooke, Dallas, Delta, Denton, Ellis, Fannin, Grayson, Henderson, Hill, Hopkins, Hunt, Johnson, Kaufman, Lamar, Navarro, Rains, Rockwall, Tarrant, and Van Zandt Counties |

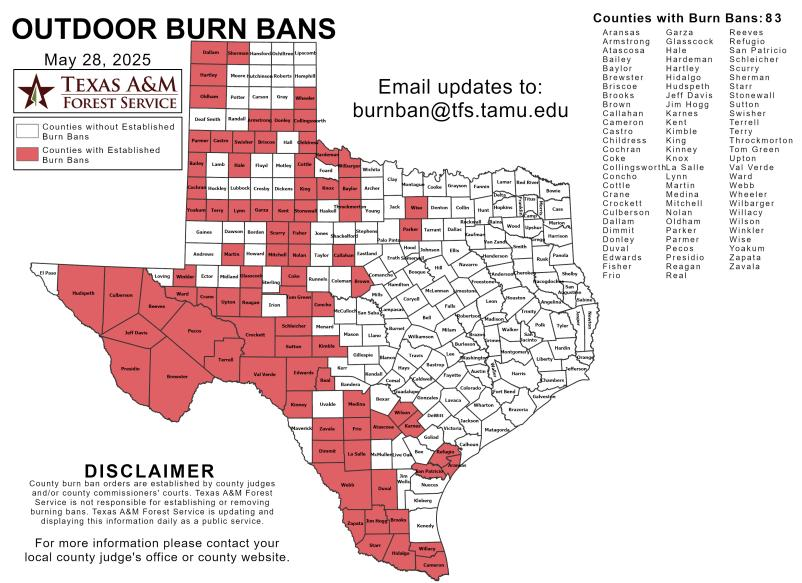
Fire Danger Forecast

Forecast Fire Danger



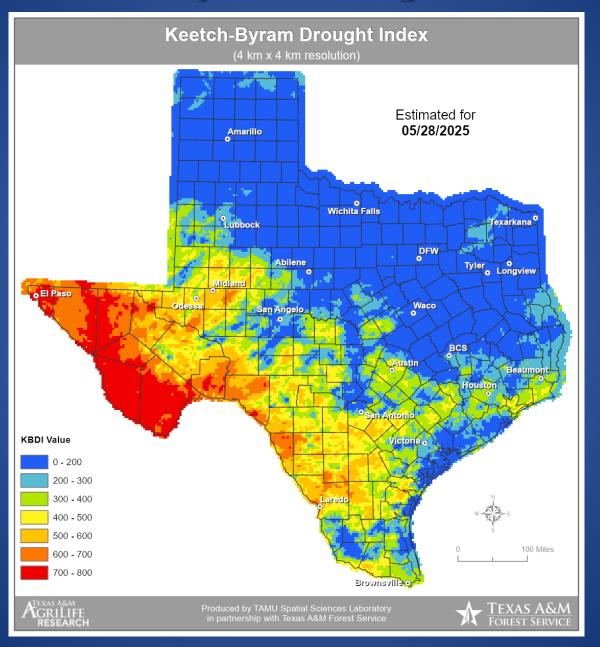


Burn Ban



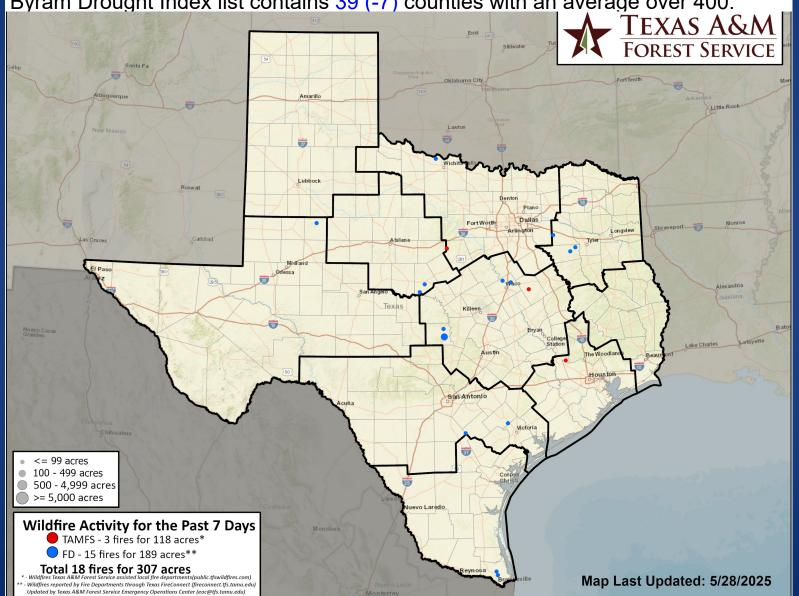
RED FLAG WARNINGS: www.weather.gov Additional map formats available at https://tfsweb.tamu.edu/Burnbans/

Keetch-Byram Drought Index



Fire Activity (*Last 24 Hours)

Report of 340 (No Change) fires and 75,028 (No Change) acres have been burned this year. There are 83 (No Change) counties with burn bans. The Keetch–Byram Drought Index list contains 39 (-7) counties with an average over 400.



Statewide Significant Events

| DATES | | LOCATION | EVENT |
|----------|----------|------------|---------------------------------------|
| 05/17/25 | 06/08/25 | Fort Worth | Concerts in the Garden |
| 05/27/25 | 05/30/25 | Fort Worth | Texas Emergency Management Conference |